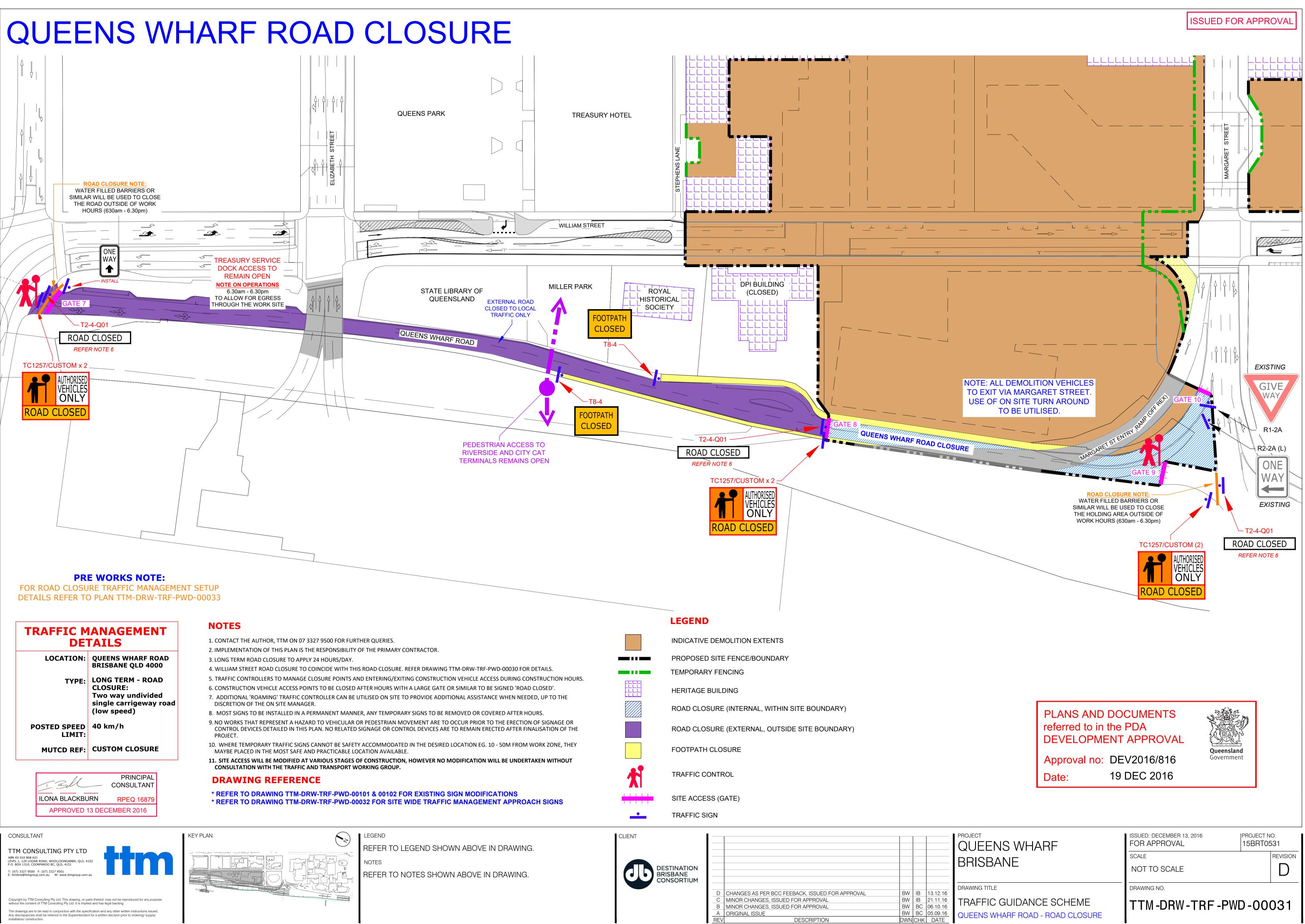
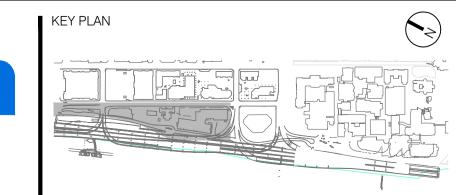


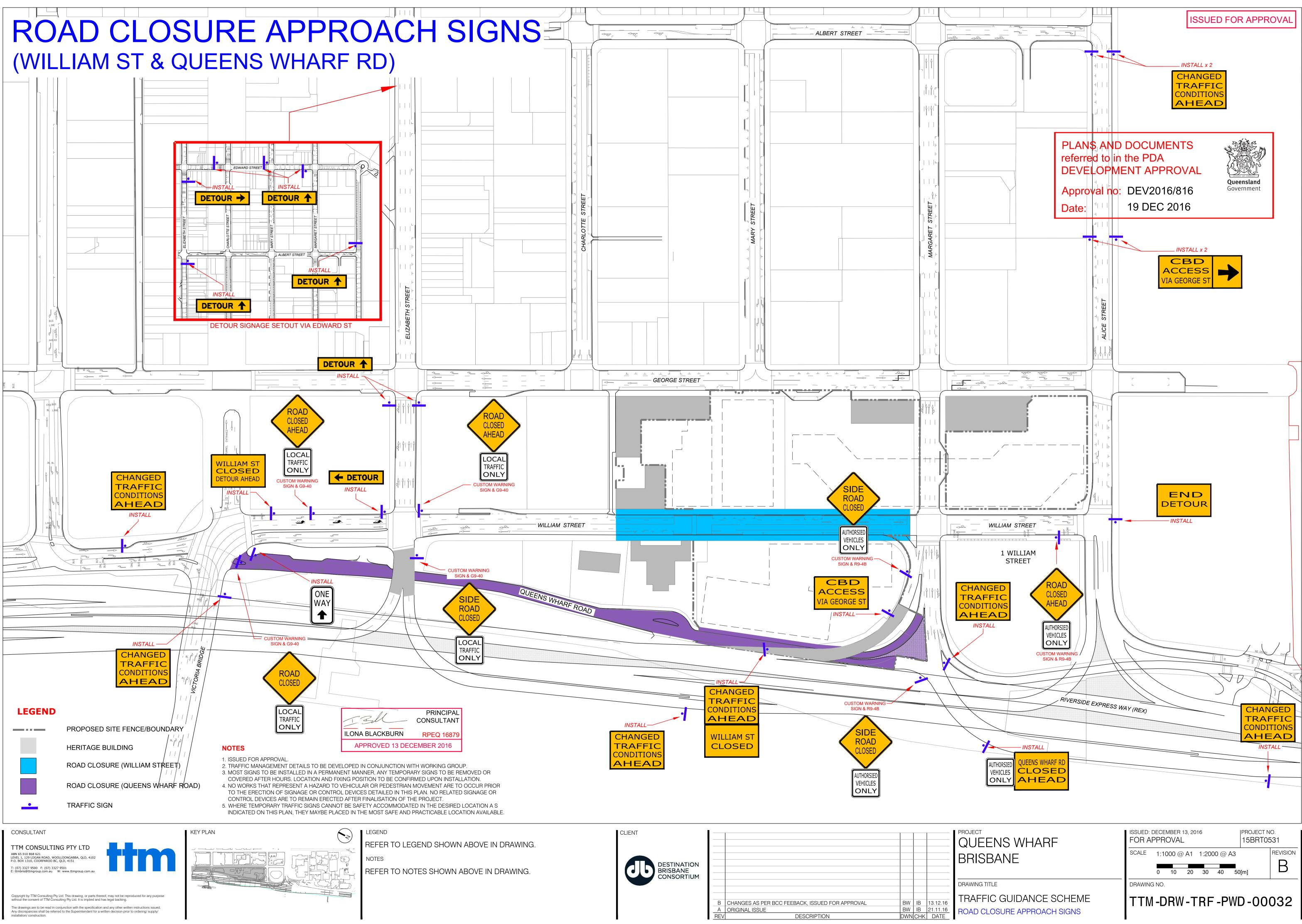
					PROJECT QUEE BRISB
Е	CHANGES AS PER BCC FEEBACK, ISSUED FOR APPROVAL	BW	IB	13.12.16	DRAWING TITI
D	MINOR CHANGES, ISSUED FOR APPROVAL	BW	IB	21.11.16	
С	WILLIAM STREET CLOSURE AREA STAGED	BW	BC	09.11.16	TRAFFIC
В	MINOR CHANGES, ISSUED FOR APPROVAL	BW	BC	06.10.16	
Α	ORIGINAL ISSUE	BW	BC	05.09.16	WILLIAM S
REV	DESCRIPTION	DWN	СНК	DATE	

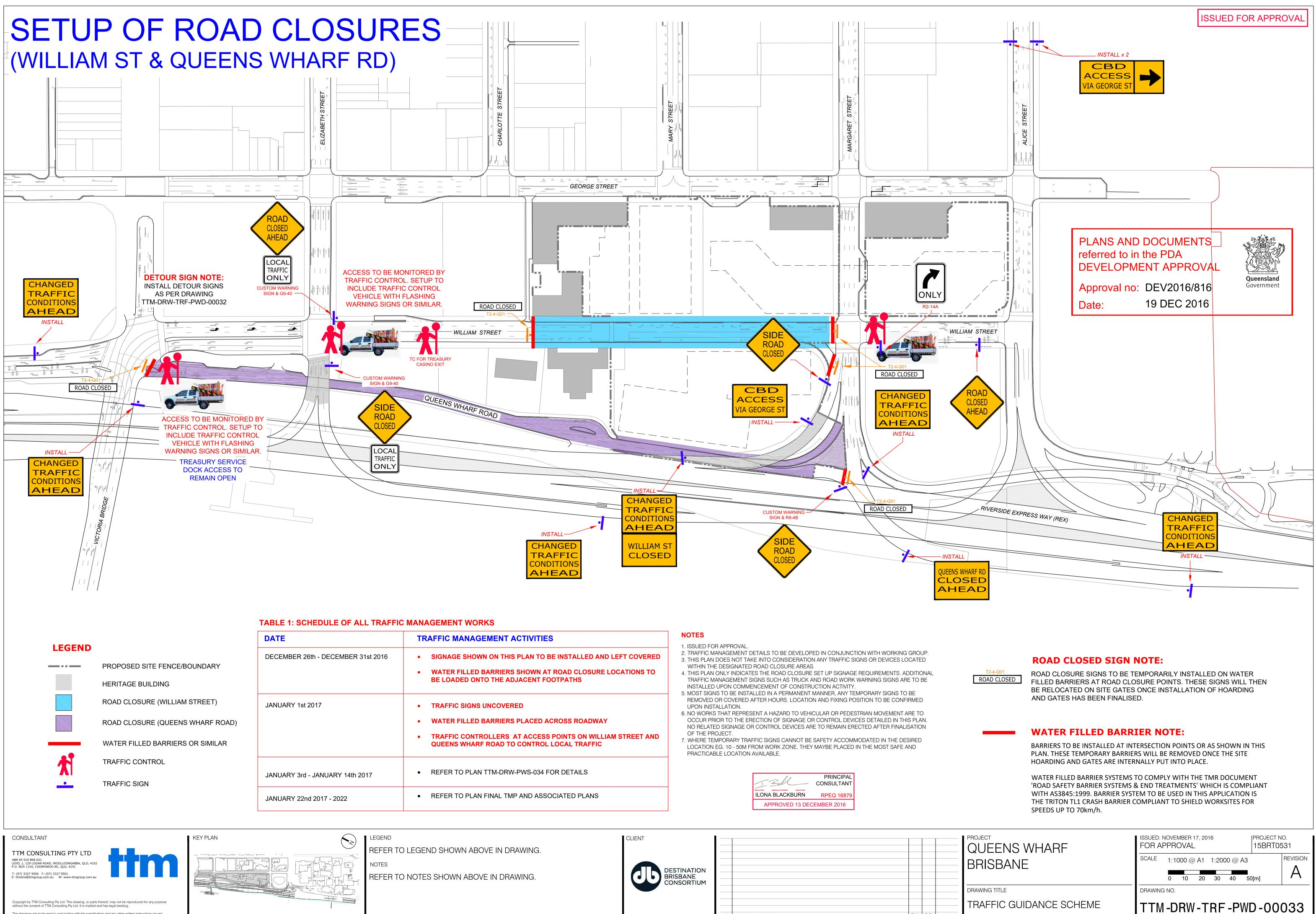


TRAFFIC MANAGEMENT DETAILS						
LOCATION:	QUEENS WHARF ROAD BRISBANE QLD 4000 LONG TERM - ROAD CLOSURE: Two way undivided single carrigeway road (low speed)					
TYPE:						
POSTED SPEED LIMIT:	40 km/h					
MUTCD REF: CUSTOM CLOSURE						
T.B.K	PRINCIPAL CONSULTANT					
ILONA BLACKBURN RPEQ 16879						



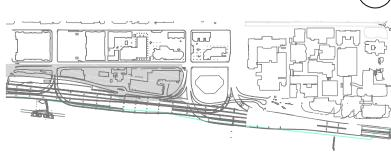
nstallation/ construction.





DATE	TR	AFFIC MANAGEME
DECEMBER 26th - DECEMBER 31st 2016	•	SIGNAGE SHOWN ON
	•	WATER FILLED BARF BE LOADED ONTO TH
JANUARY 1st 2017	•	TRAFFIC SIGNS UNC
	•	WATER FILLED BARF
	•	TRAFFIC CONTROLL
JANUARY 3rd - JANUARY 14th 2017	•	REFER TO PLAN TTM
JANUARY 22nd 2017 - 2022	•	REFER TO PLAN FINA





The drawings are to be read in conjunction with the specification and any other written instructions issued Any discrepancies shall be referred to the Superintendent for a written decision prior to ordering/ supply nstallation/ construction.

I.B.K	PRINCIPAL CONSULTANT
ILONA BLACKBURN	RPEQ 16879
APPROVED 13 DEC	EMBER 2016

N DRAWING.							QUE
DRAWING.	DESTINATION BRISBANE CONSORTIUM						BRIS
	CONSORTION						DRAWING T
						 	TRAFF
		A	ORIGINAL ISSUE	DESCRIPTION	BW DWN	 17.11.16 DATE	SETUP C

OF LONG TERM ROAD CLOSURES