PLANS AND DOCUMENTS referred to in the PDA DEVELOPMENT APPROVAL



Approval no: DEV2022/1321

Date: 27 February 2023



CARSELDINE VILLAGE (STAGE V)
BEAMS ROAD | CARSELDINE

LANDSCAPE CONCEPT PLAN

PREPARED BY



Economic Development Queensland



BEAMS ROAD | CARSELDINE (STAGE V)

LANDSCAPE CONCEPT PLAN



Economic Development Queensland

Information within this document is the property of Saunders Havill Group and is not authorised for reproduction or use in whole or part without written permission. All concept designs and artwork within this document is copyright of and remains the property of Saunders Havill Group. All rights reserved. Any unauthorised or redistribution of part or all of in any form without prior consent from Saunders Havill Group is strictly prohibited.

Reproduction or redistributing design or artwork concept provided by Saunders Havill Group regardless of format, shall adhere to the following guideline:

- the design/artwork concept should not be edited or changed aesthetically, however it can be cropped or framed to suit respective mediums;

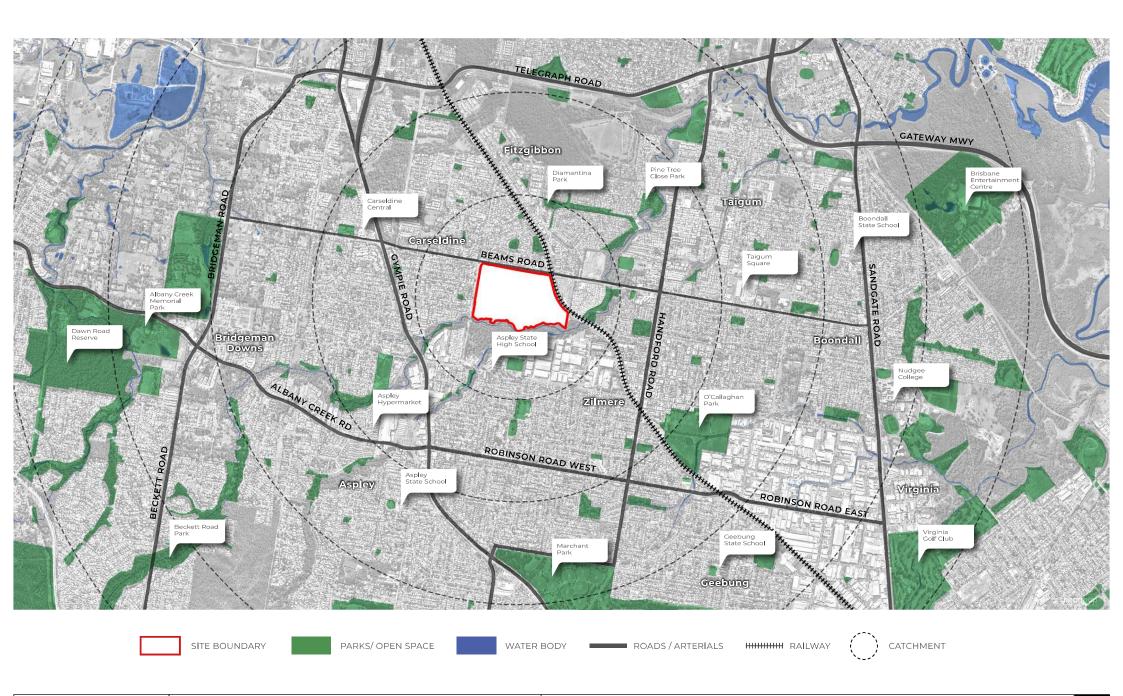
- any perseasive changes to the design/artwork concept if approved shall be instructed by Saunders Havill Group's client only and not by other third parties

- any necessary changes to the design/artwork concept if approved shall be instructed by Saunders Havill Group's client only and not by other third parties unless agreed to between Saunders Havill Group and the client.

These plans have been prepared for the exclusive use of the client. Saunders Havill Group do not accept responsibility for any use of or reliance upon the contents of these drawings by any third party.

CONTENTS

- 01 COVER PAGE
- 02 CONTENTS
- 03 SITE CONTEXT
- 04 SITE ANALYSIS
- 05 SITE MASTER PLAN
- 06 SECTION A
- 07 SECTION B
- 08 STREET TREE IRRIGATION TREATMENT
- 09 INDICATIVE PLANT PALETTE







03



AND MAIN ROADS

4. EXISTING VEGETATION

2. CARSELDINE GOVERNMENT PRECINCT

3. EXISTING CHILDCARE CENTRE







- - WATERWAY

STAGE BOUNDARY

STAGE V (SUBJECT SITE)

- 6. STAGE 1 DEVELOPMENT
- 7. STAGE 2 DEVELOPMENT
- 8. STAGE 3A DEVELOPMENT
- 9. PROPOSED CHILDCARE CENTRE

10. STAGE 4A DEVELOPMENT 11. STAGE 4B DEVELOPMENT





SITE BOUNDARY
STAGE BOUNDARY



POTENTIAL PASSIVE IRRIGATION
- Final locations TBA. Refer P08
for indicative section and species



INDICATIVE STREET LIGHTING - Final locations TBA.



EXISTING STREET LIGHTING

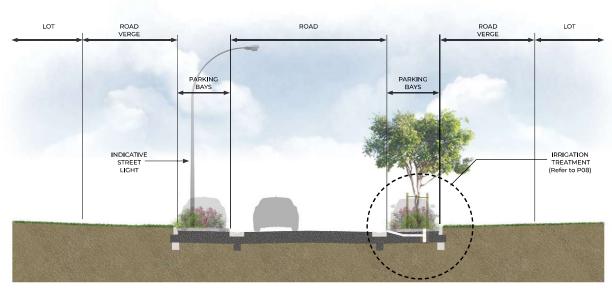
- 1. CIVIC PLAZA
- 2. FUTURE CARPARK
- 3. MIXED USE ALLOTMENT (VILLAGE HEART)
- 4. RAMP ACCESS
- 5. STREET PARKING
- 6. 1.5m CONCRETE FOOTPATH
- 7. INDICATIVE STREET TREES
- 8. FEATURE LANDSCAPING
- 9. TURFED AREA- Interim verge treatment.Works by EDQ
- 10. ROAD RESUMPTION
- 11. INDICATIVE DRIVEWAY CROSSOVER LOCATIONS
 - Subject to Future Developer
- 12. POTENTIAL WORKS TO ADJOINING LOT
- 13. RAISED SHARED ZONE
 Exposed Aggregate Finish. Refer to civil's drawings for additional details
- 14. PROPOSED ACCESS EASEMENT
- Refer to Engineers

NOTE: ULTIMATE VERGE TREATMENTS BY FUTURE DEVELOPER - IN CONJUNCTION WITH COMMERCIAL DEVELOPMENT.

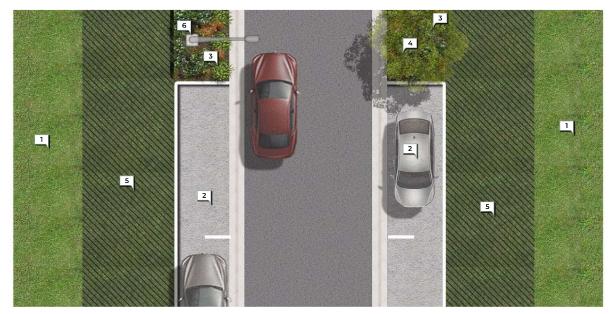








SECTION A: MEANDER STREET



PLAN VIEW



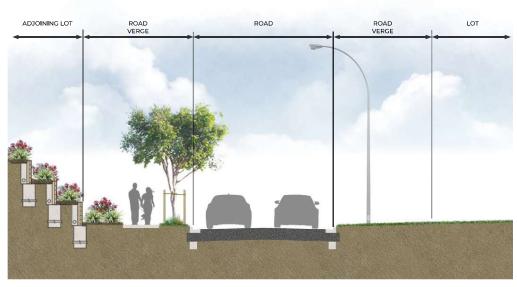
ADDITIONAL TREE STAKE
ARRANGEMENT TO AID TREE
PROTECTION



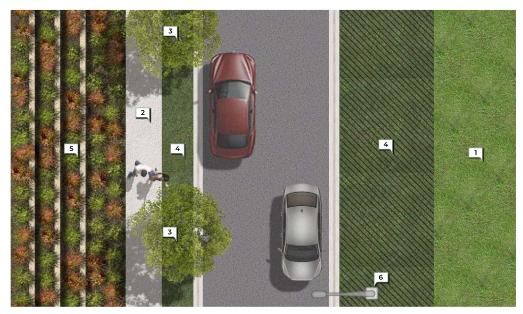
ULTIMATE VERGE TREATMENTS BY FUTURE DEVELOPER - IN CONJUNCTION WITH COMMERCIAL DEVELOPMENT

- PROPERTY LOT
- 2. STREET PARKING BAYS
- 3. FEATURE PLANTING
- 4. SHADE TREES
- 5. TURFED AREA
- 6. INDICATIVE STREET LIGHT





SECTION B: MEANDER STREET



PLAN VIEW

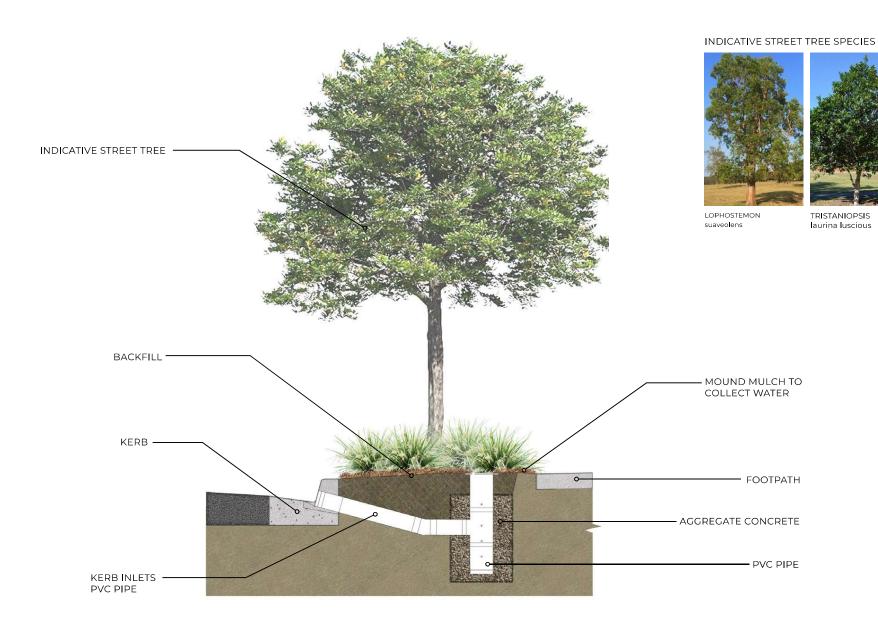


ADDITIONAL TREE STAKE
ARRANGEMENT TO AID TREE
PROTECTION



ULTIMATE VERGE TREATMENTS
BY FUTURE DEVELOPER
- IN CONJUNCTION WITH
COMMERCIAL DEVELOPMENT

- 1. PROPERTY LOT
- 2. 1.5m PEDESTRIAN FOOTPATH
- SHADE TREES
- 4. TURFED AREA
- 5. LANDSCAPED RETAINING WALLS
- 6. INDICATIVE STREET LIGHT



WATERHOUSEA

floribunda



- 1. ACACIA concurrens (Black Wattle)
- 2. BUCKINGHAMIA celissima (Ivory Curl)
- 3. CORYMBIA citriodora (Lemon-scented Gum)
- 4. CORYMBIA intermedia (Pink Bloodwood)
- 5. DELONIX regia (Royal Poinciana)
- 6. EUCALYPTUS siderophloia (Northern Grey Ironbark)
- 7. EUCALYPTUS tereticornis (Forest Red Gum)
- 8. LOPHOSTEMON suaveolens (Swamp Box)
- 9. TRISTANIOPSIS laurina luscious (Water Gum)
- 10. WATERHOUSEA floribunda (Weeping Lilli Pilli)

SHRUBS / GROUNDCOVERS

- 11. ALCANTAREA imperialis 'Rubra' (Imperial Bromeliad)
- 12. CRINUM pedunculatum (Swamp Lily)
- 13. DIETES bicolor (Dietes)
- 14. DORYANTHES excelsa (Gymea Lily)
- 15. LIRIOPE muscari (Evergreen Giant)
- 16. PHILODENDRON xanadu (Winterbourn)
- 17. PHYLLANTHUS myrtifolius (Mousetail Plant)
- 18. PITTOSPORUM (Miss Muffet)
- 19. RAPHIS excelsa (Rhapis Palm)
- 20. WESTRINGIA fruticosa (Jervis Gem)
- 21. ZAMIA furfuracea (Cardboard Cycad)





Prepared by: Saunders Havill Group 9 Thompson Street, Bowen Hills QLD 4006 T. 1300 123 744 ABN 24 144 972 949

Economic Development Queensland

Prepared for: Economic Development Queensland Richard Bender Richard.bender@dsdti.qld.gov.au

www.saundershavill.com