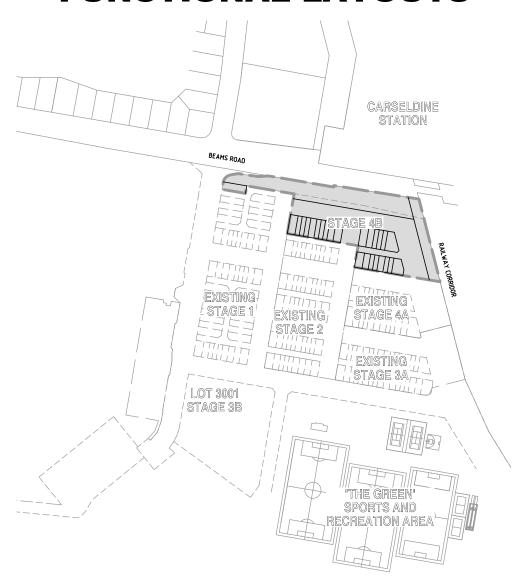


STAGE 4B FUNCTIONAL LAYOUTS



PLANS AND DOCUMENTS referred to in the PDA **DEVELOPMENT APPROVAL**

Approval no: DEV2022/1285

Date:

20 October 2022

Queensland

PLAN SCALE 1:2000

DRAWING INDEX

DRAWING NO.	DRAWING TITLE
21-230-100	FUNCTIONAL LAYOUT - LOCALITY PLAN - DRAWING INDEX
21-230-101	FUNCTIONAL LAYOUT - EARTHWORKS PLAN
21-230-102	FUNCTIONAL LAYOUT - ROAD WORKS
21-230-103	FUNCTIONAL LAYOUT - TYPICAL SECTIONS
21-230-104	FUNCTIONAL LAYOUT - STORMWATER
21-230-105	FUNCTIONAL LAYOUT - SEWER
21-230-106	FUNCTIONAL LAYOUT - WATER RETICULATION
21-230-107	FUNCTIONAL LAYOUT - OVERALL SERVICES
21-230-108	FUNCTIONAL LAYOUT - POSSIBLE FLOOR & PAD LEVELS

DO NOT SCALE THIS DRAWING IF IN DOUBT - ASK!





No	Description	Date
Α	FOR APPROVAL	23.03.20

REVISIONS

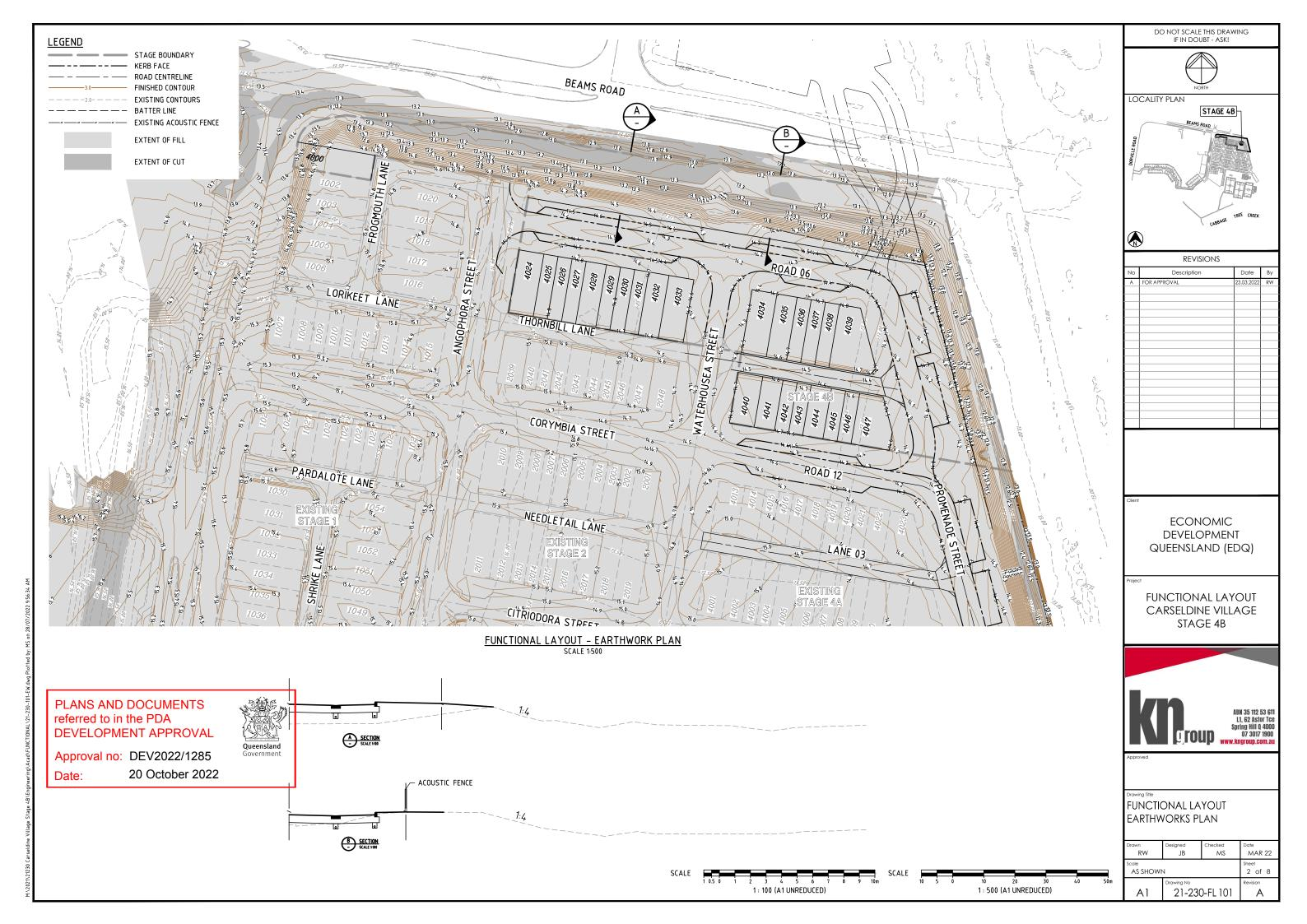
ECONOMIC DEVELOPMENT QUEENSLAND (EDQ)

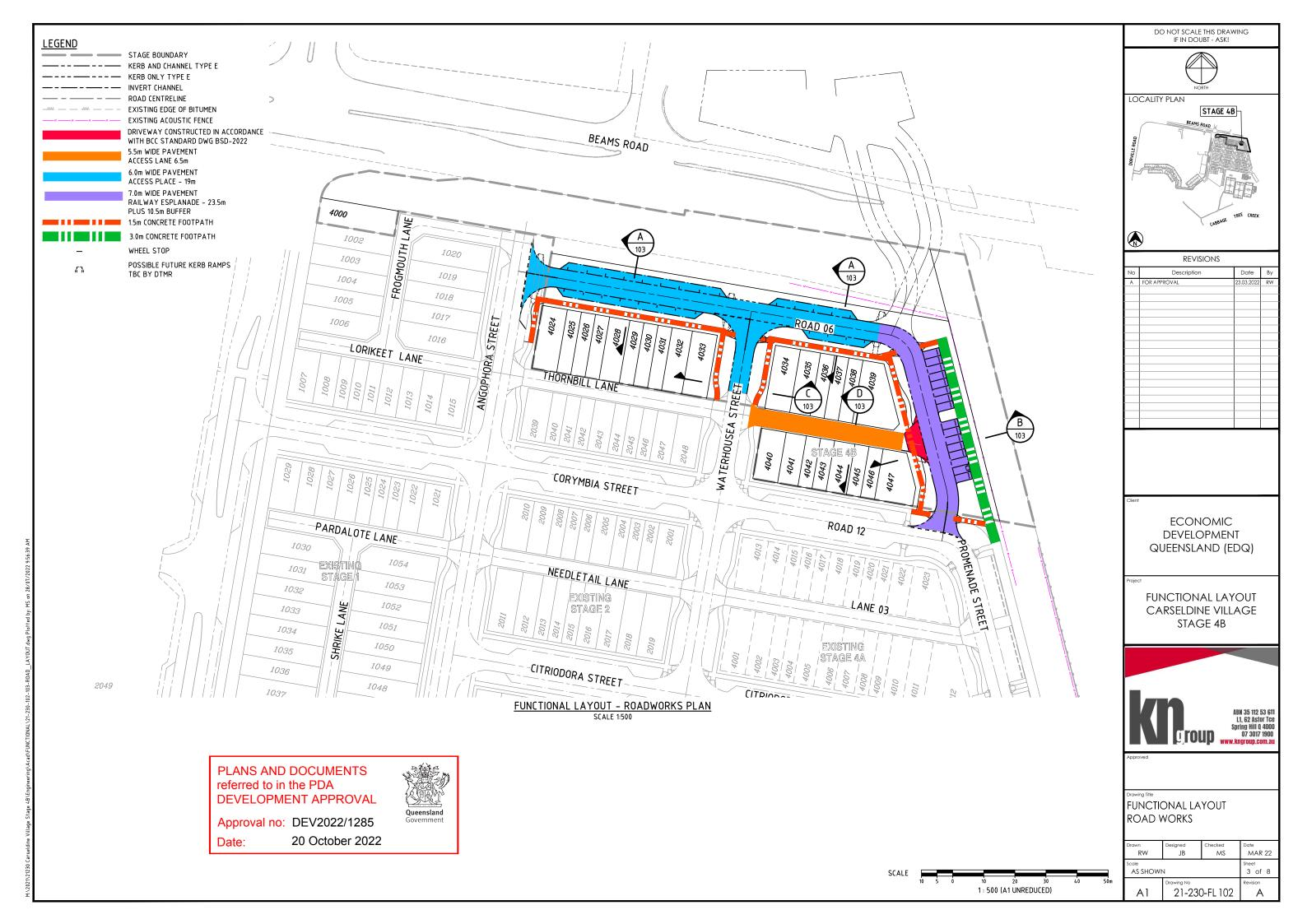
FUNCTIONAL LAYOUT CARSELDINE VILLAGE STAGE 4B

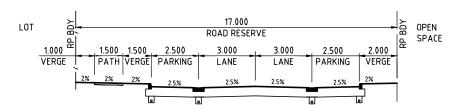


FUNCTIONAL LAYOUT LOCALITY PLAN DRAWING INDEX

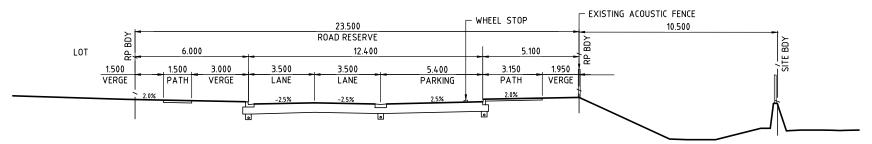
rawn RW	Designed JB	Checked MS	MAR 22	
cale AS SHOW1	٧	Sheet 1 of 8		
A1	21-230-FL100		Revision	



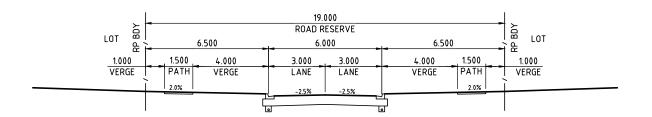




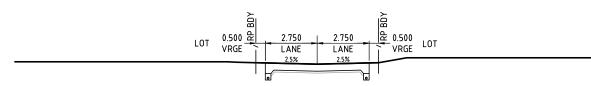
A SECTION ACCESS PLACE - 17m 102 SCALE 1:100



B SECTION RAILWAY ESPLANADE - 23.5m PLUS 10.5m BUFFER
102 SCALE 1:100







D SECTION ACCESS LANE - 6.5m 102 SCALE 1:100

PLANS AND DOCUMENTS referred to in the PDA DEVELOPMENT APPROVAL



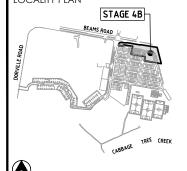
Approval no: DEV2022/1285

Date: 20 October 2022

DO NOT SCALE THIS DRAWING IF IN DOUBT - ASK!



LOCALITY PLAN



REVISIONS			
No	Description	Date	Ву
Α	FOR APPROVAL	23.03.2022	RV
			_

ECONOMIC DEVELOPMENT QUEENSLAND (EDQ)

Proiect

FUNCTIONAL LAYOUT CARSELDINE VILLAGE STAGE 4B



FUNCTIONAL LAYOUT
TYPICAL SECTIONS

Drawn RW	Designed JB	Checked MS	Date MAR 22	
Scale Sheet 4 of 8				
A1	Drawing No 21-230-FL 103		Revision A	

SCALE 1 0.5 0 1 2 3 4 5 6 7 8 9 10m 1: 100 (A1 UNREDUCED)

