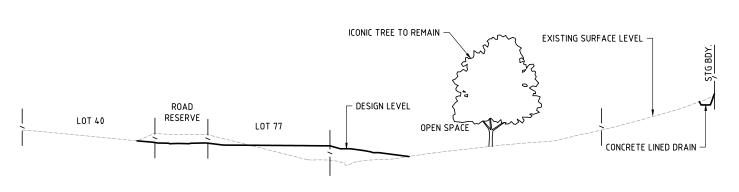


TYPICAL SANDSTONE BOULDER
RETAINING WALL DETAIL
SCALE NTS





DO NOT SCALE THIS DRAWING
IF IN DOUBT - ASK!

LOCALITY PLAN

REVISIONS					
No	Description	Date	Ву		
Α	ISSUED FOR APPROVAL	31.05.2021	CDB		
В	EDQ RFI RESPONSE	03.09.2021	CDB		
Associated Consultants					

Clien

ECONOMIC DEVELOPMENT QUEENSLAND (EDQ)

Proje

OXLEY SECONDARY COLLEGE REDEVELOPMENT STAGE 2

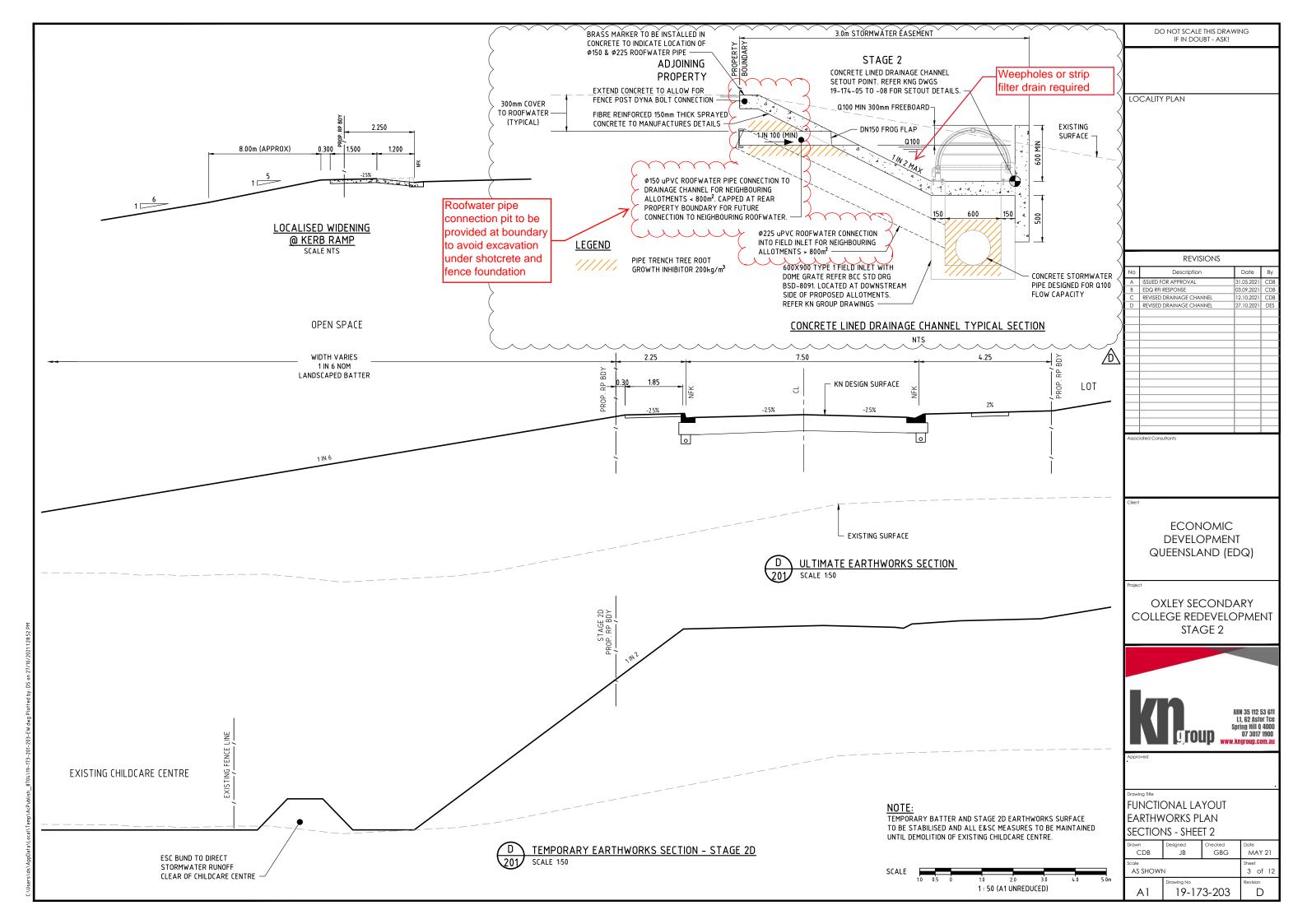


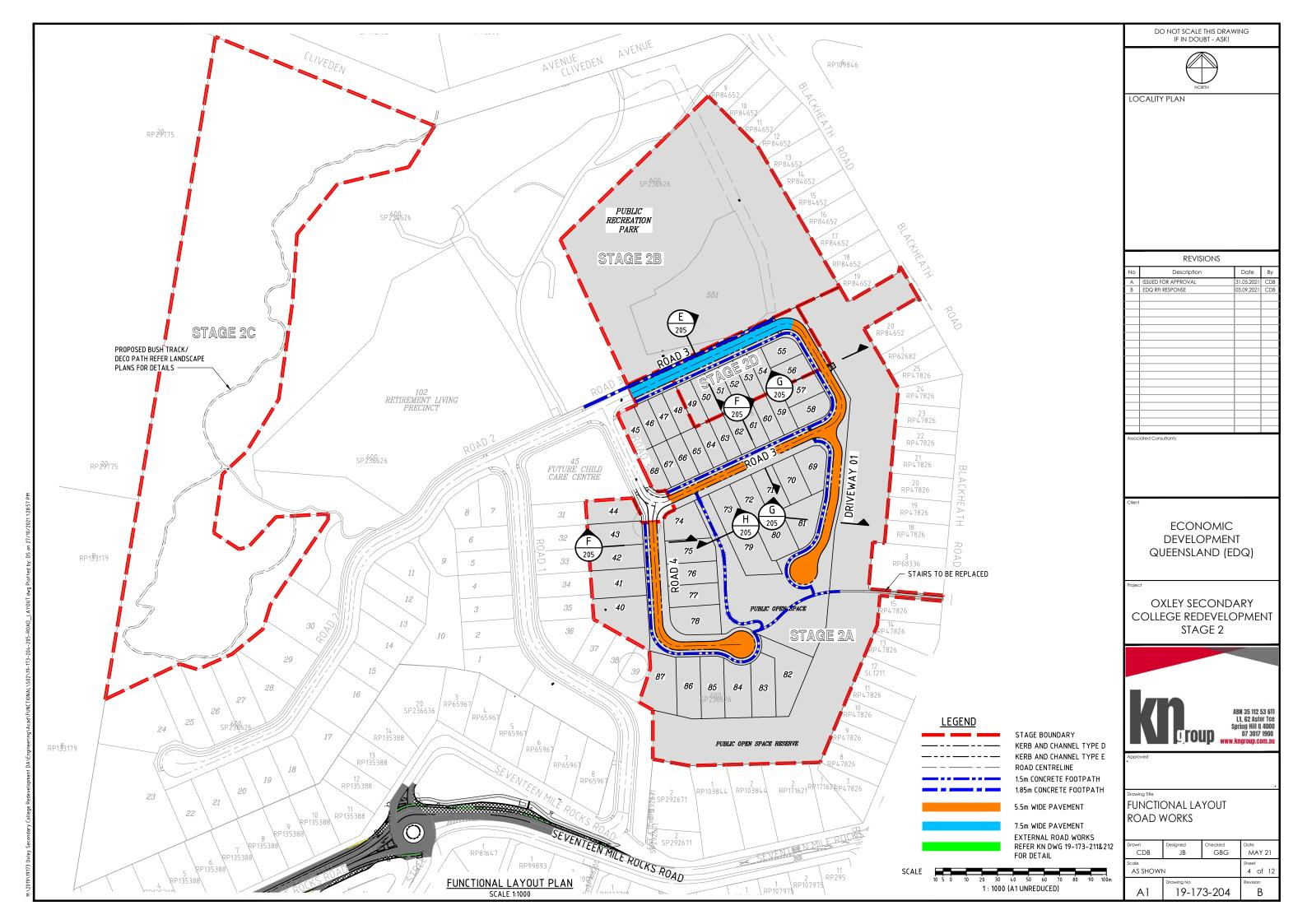
pproved

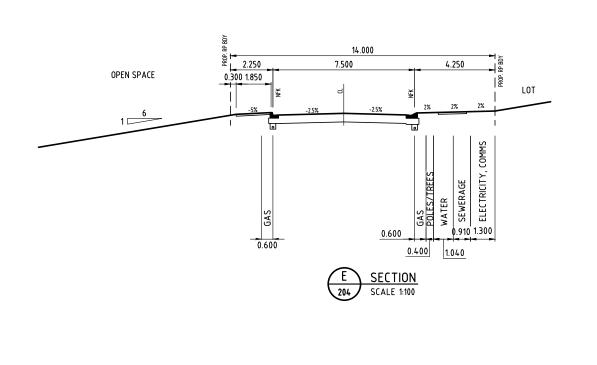
FUNCTIONAL LAYOUT EARTHWORKS PLAN SECTIONS - SHEET 1

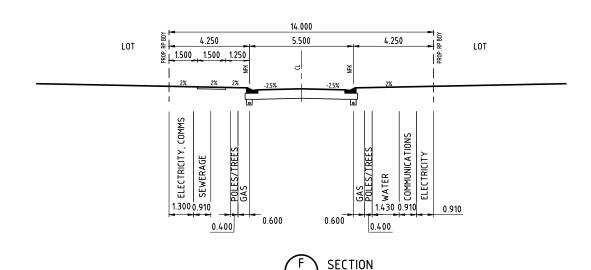
| Designed | Checked | Date | Checked | CDB | Date | Checked | CDB | CDB

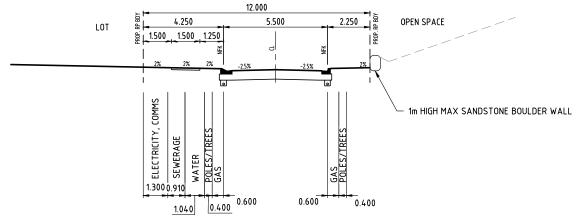
SCALE 10 5 0 10 20 30 40 50m 1:500 (A1 UNREDUCED)



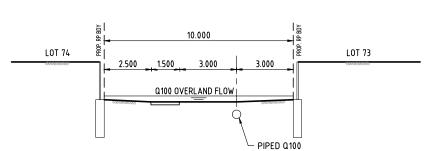




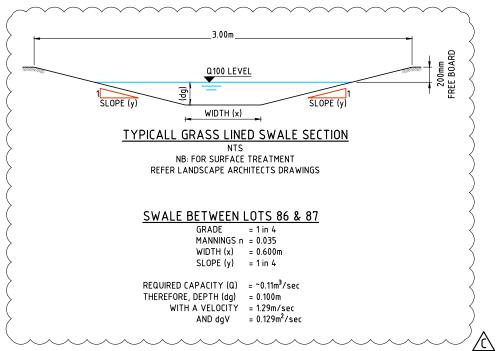




SECTION SCALE 1:100







DO NOT SCALE THIS DRAWING IF IN DOUBT - ASK!

LOCALITY PLAN

REVISIONS					
No	Description	Date	Ву		
Α	ISSUED FOR APPROVAL	31.05.2021	CDB		
В	EDQ RFI RESPONSE	03.09.2021	CDB		
С	REVISED TYPICAL SECTION	14.10.2021	CDB		
		Ì			

Clien

ECONOMIC DEVELOPMENT QUEENSLAND (EDQ)

Project

OXLEY SECONDARY
COLLEGE REDEVELOPMENT
STAGE 2



• •

FUNCTIONAL LAYOUT TYPICAL SECTIONS

Drawn	Designed	Checked	Date
CDB	JB	GBG	MAY 21
Scale	Sheet		
AS SHOWN	5 of 12		
Al	Drawing No 19-17	Revision	

1 0.5 0 1 2 3 4 5 6 7 8 9 10m 1 : 100 (A1 UNREDUCED)

