
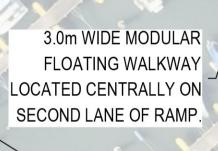


## APPENDIX C BOAT RAMP BY CARDNO





O BE DEMOL TO ALLOW UNRESTRICTED WATER ACCESS TO BOAT RAMP.

2)) 5

1 METRE WIDE

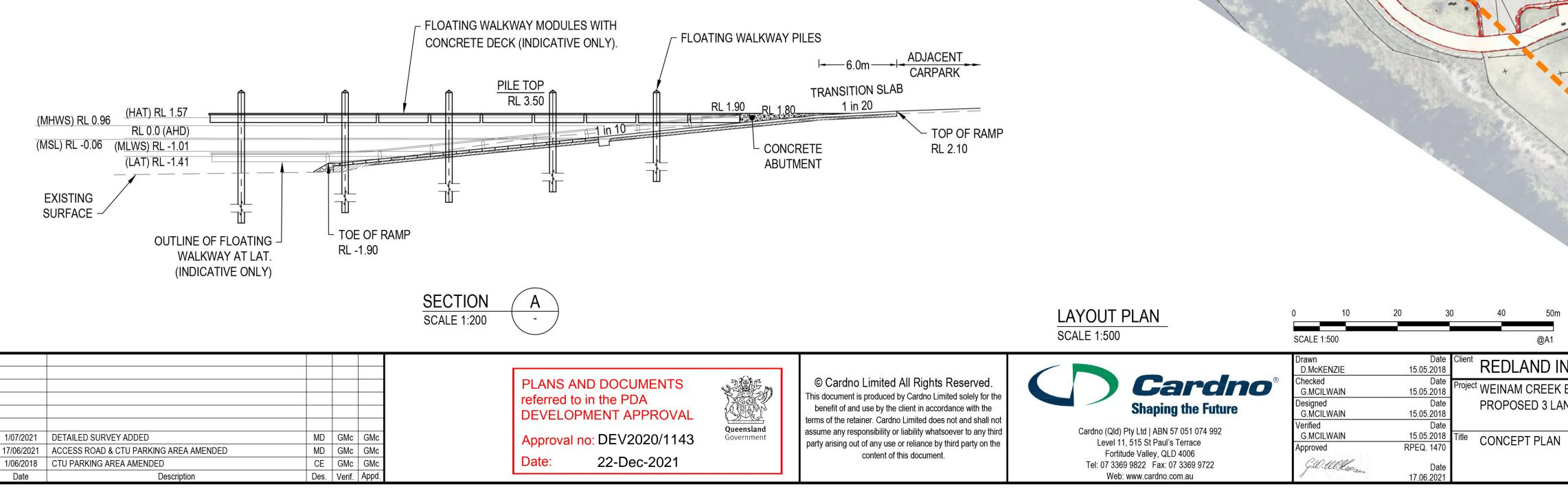
PRECAST PLANKS

BELOW MSL.

RP75327

5

RP75327



12 RP75327

RP75327

10

RP75327

9

RP75327

8

RP75327

ANDSCAPING

- - - - -

. . . . . . . . .

AUSTER STREET

Б

