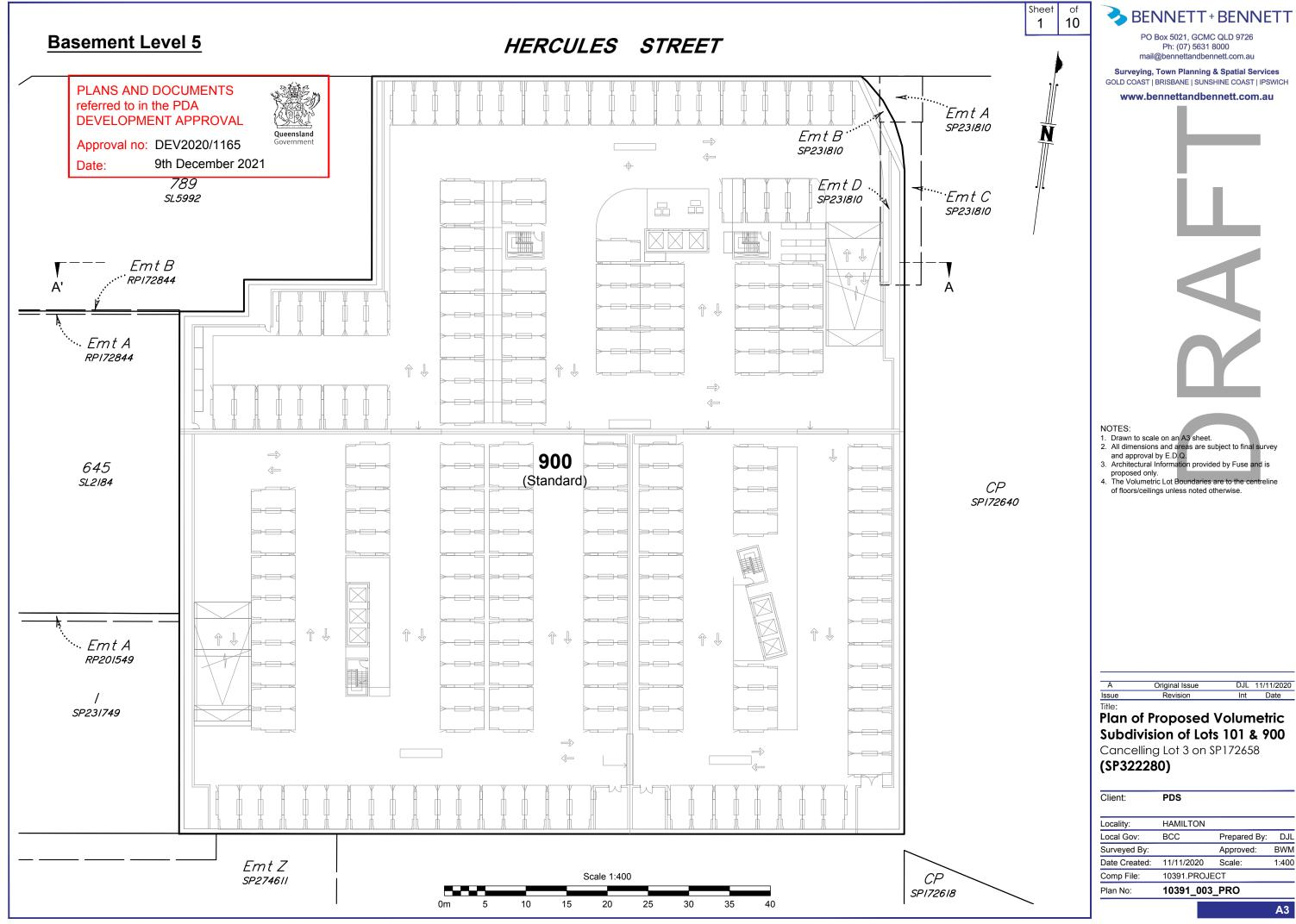
APPENDIX D SUBDIVISION PLANS

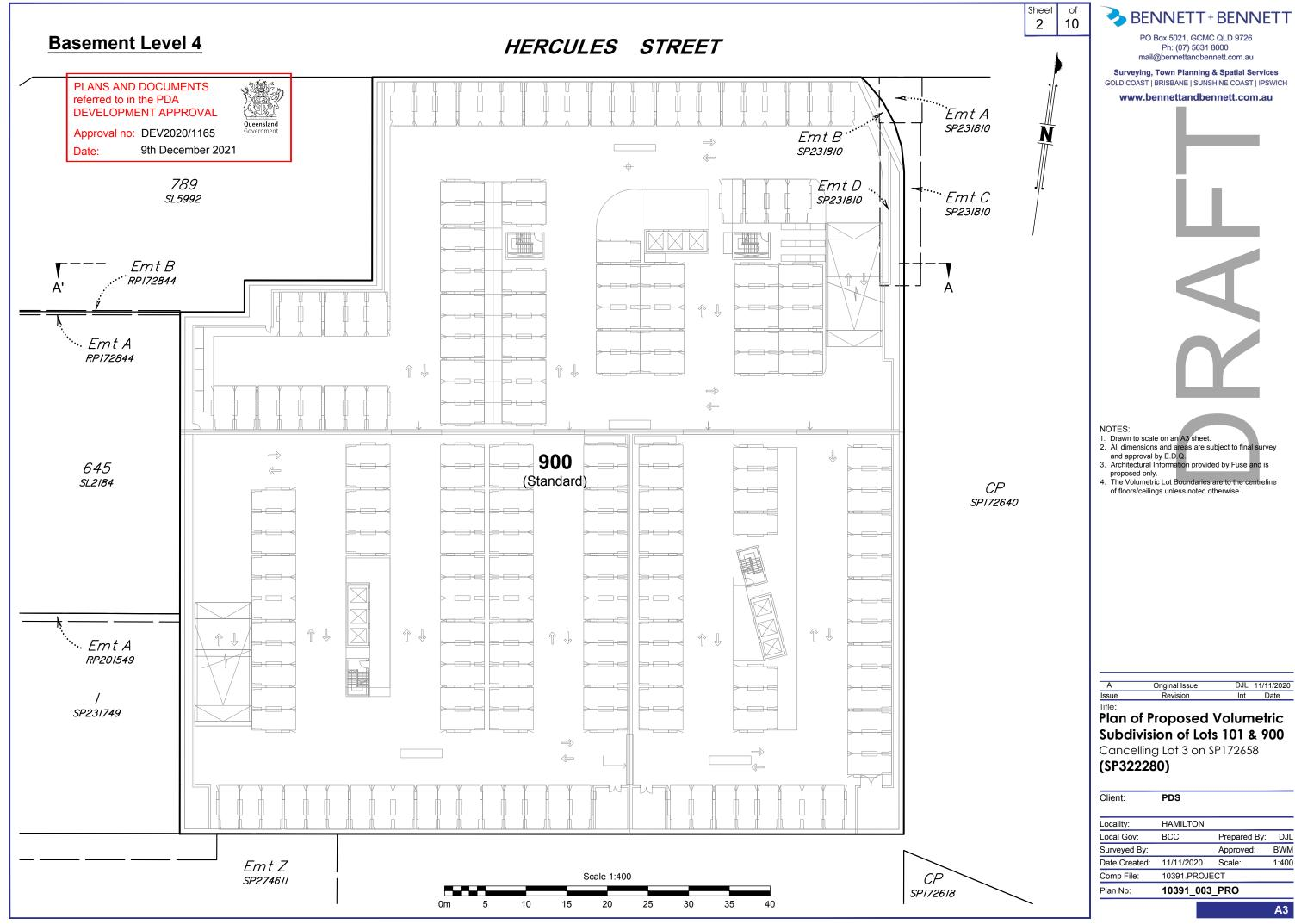
PLANS AND DOCUMENTS referred to in the PDA DEVELOPMENT APPROVAL

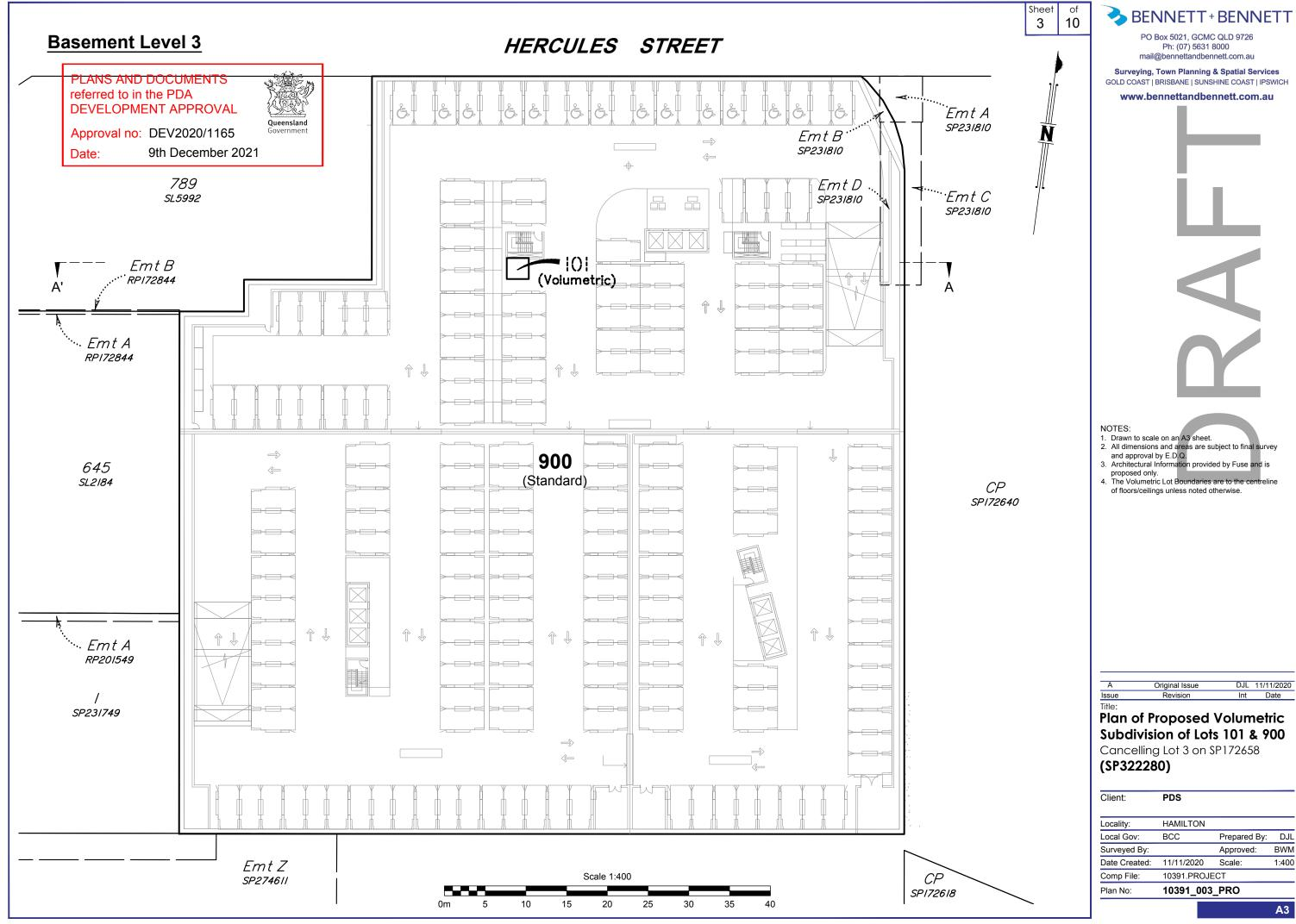


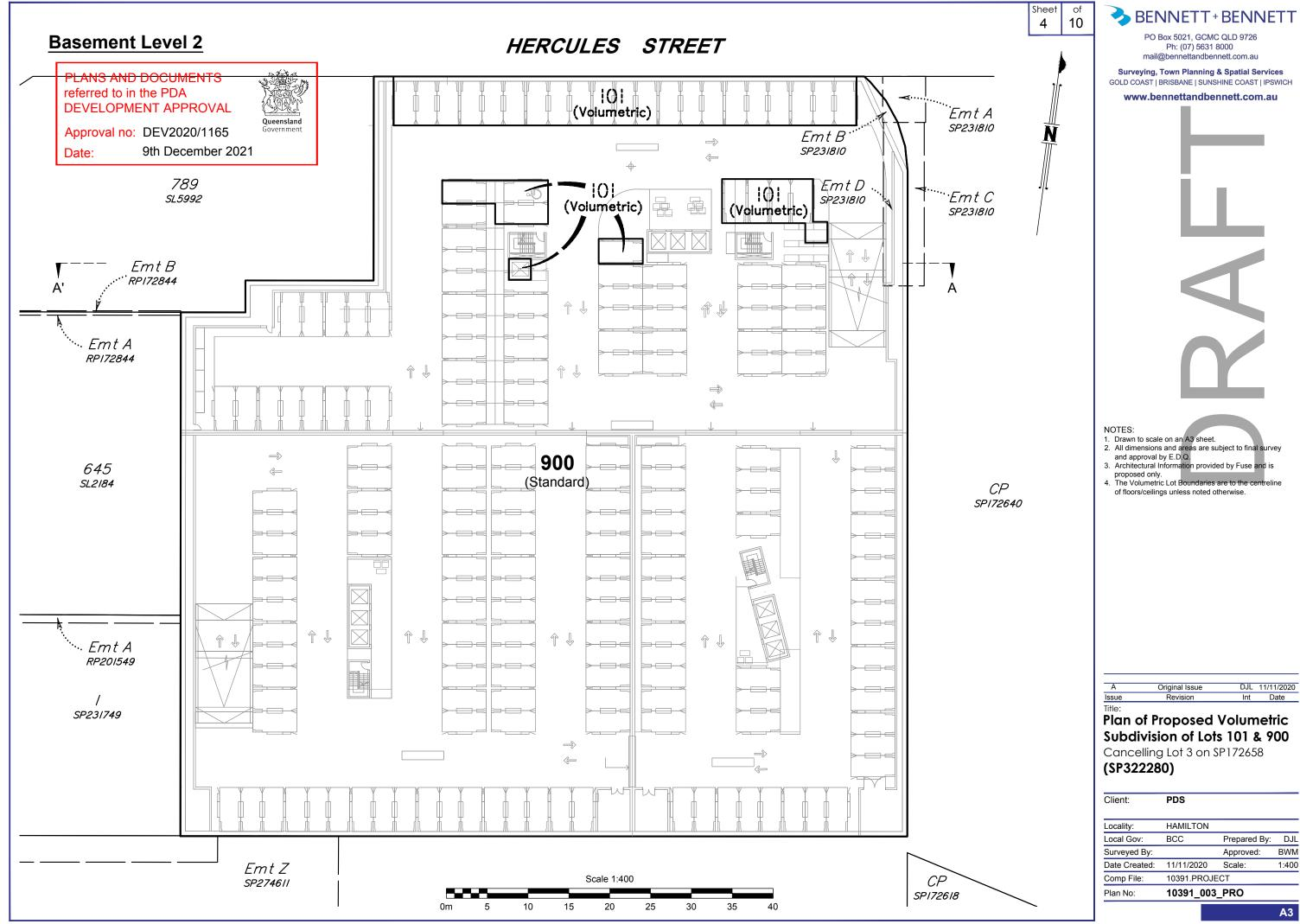
Approval no: DEV2020/1165

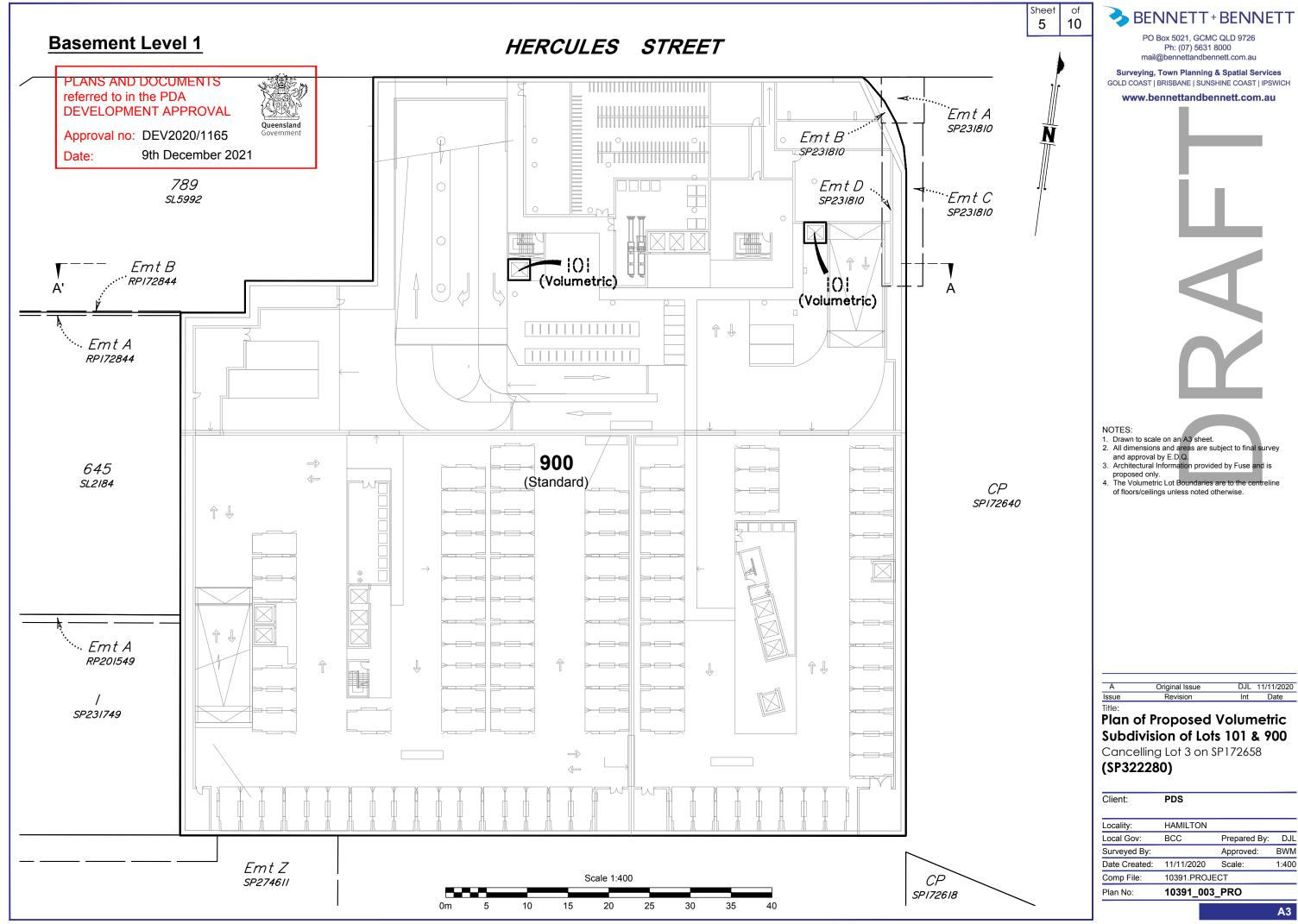
Date: 9th December 2021

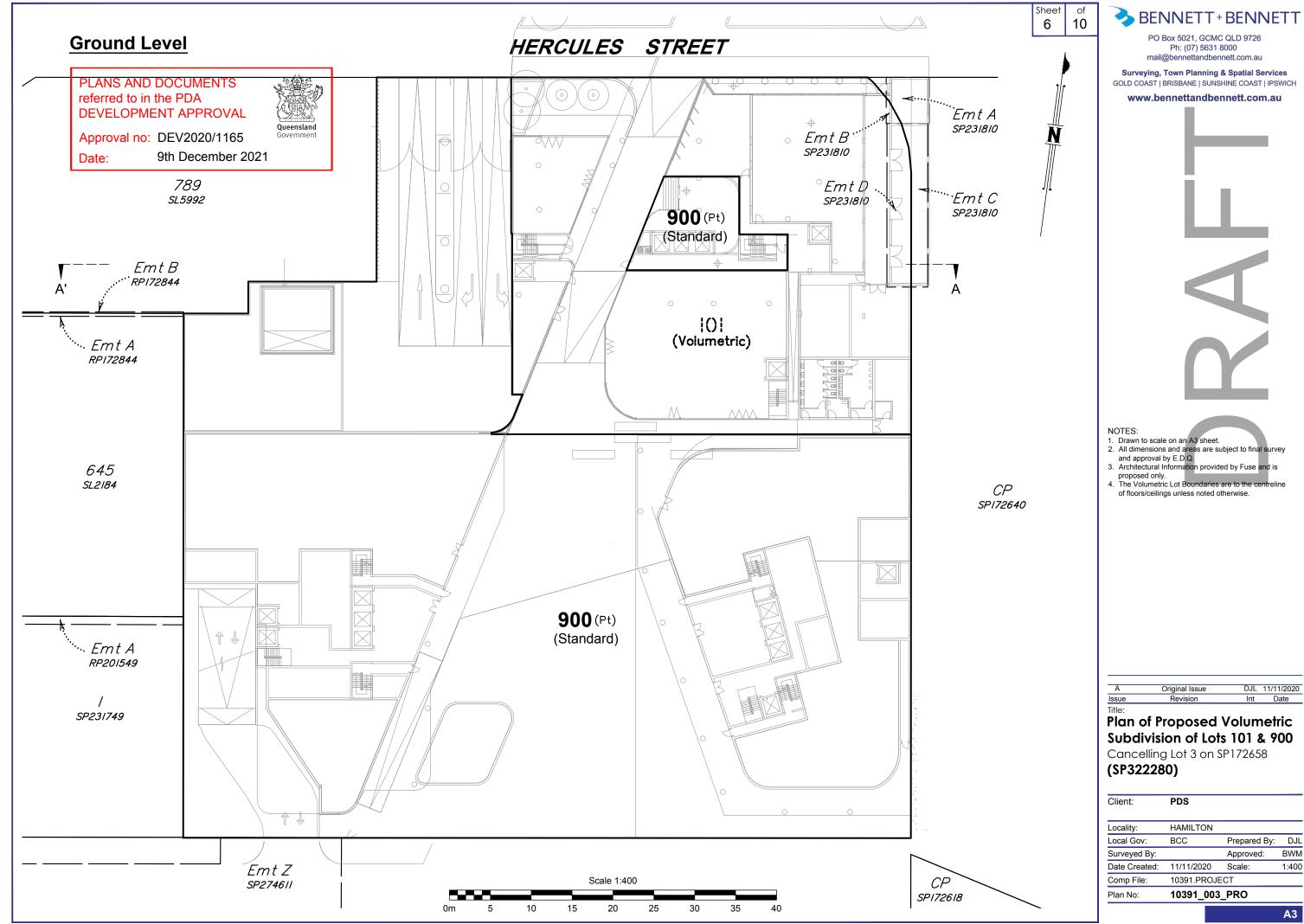


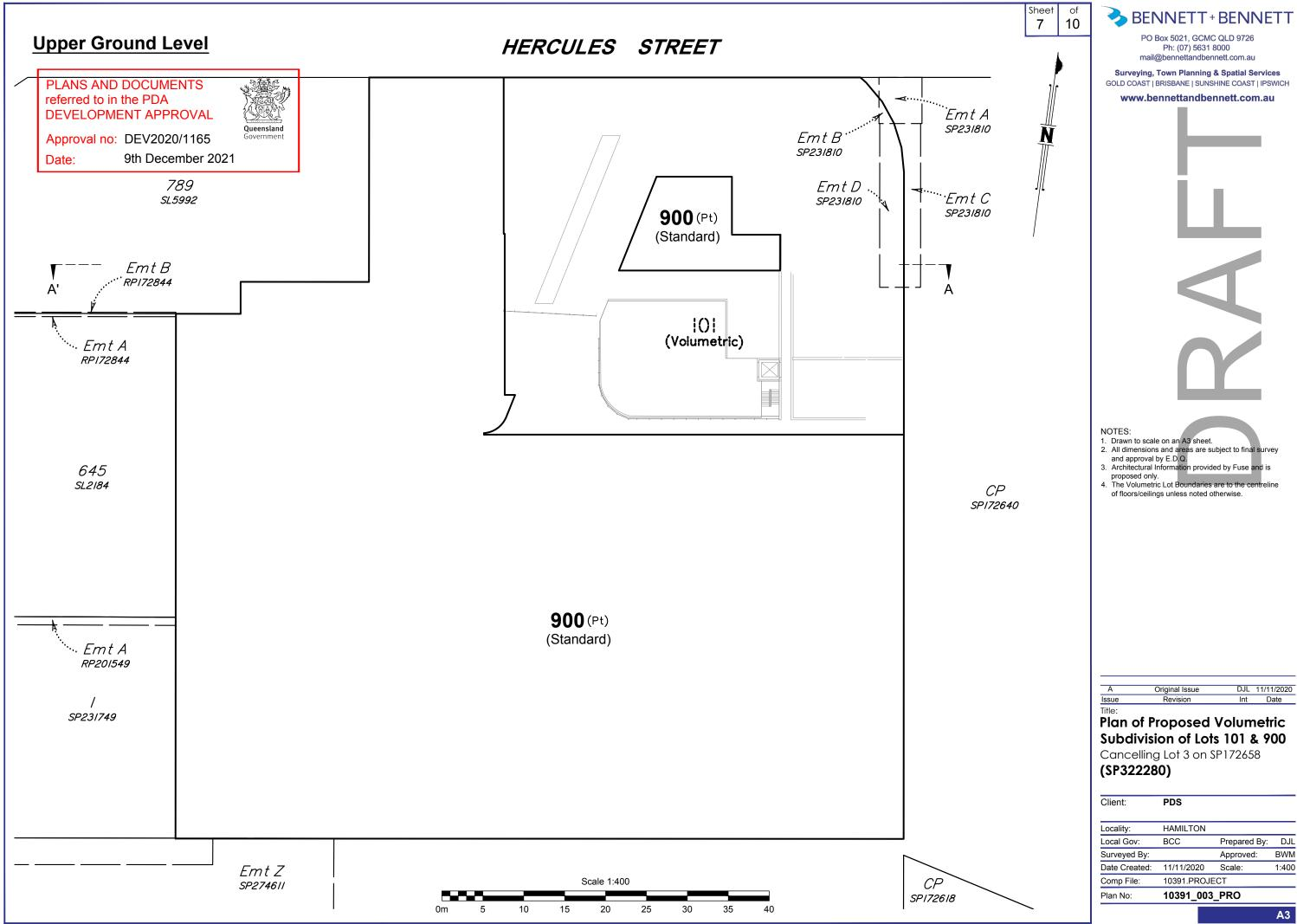


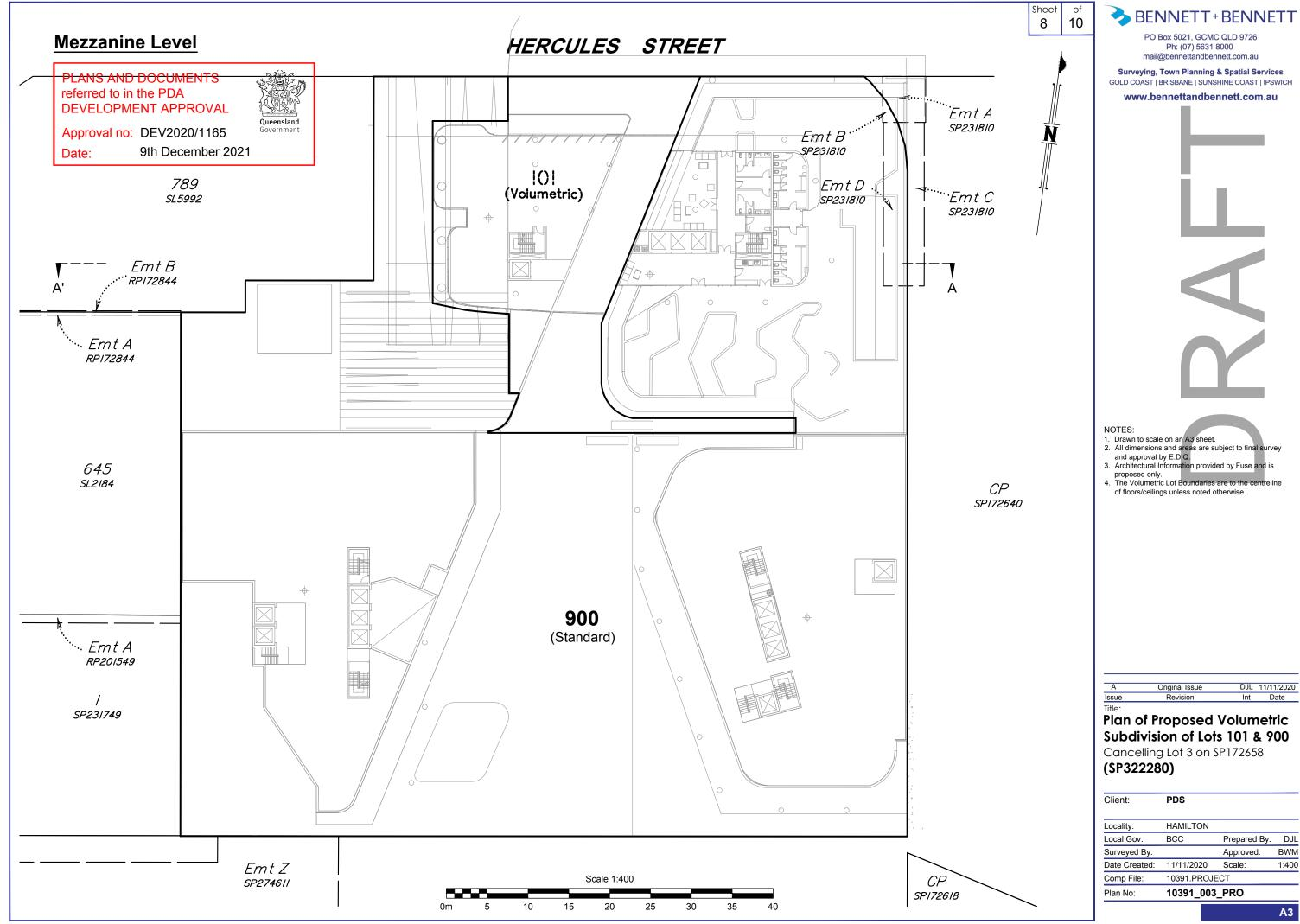


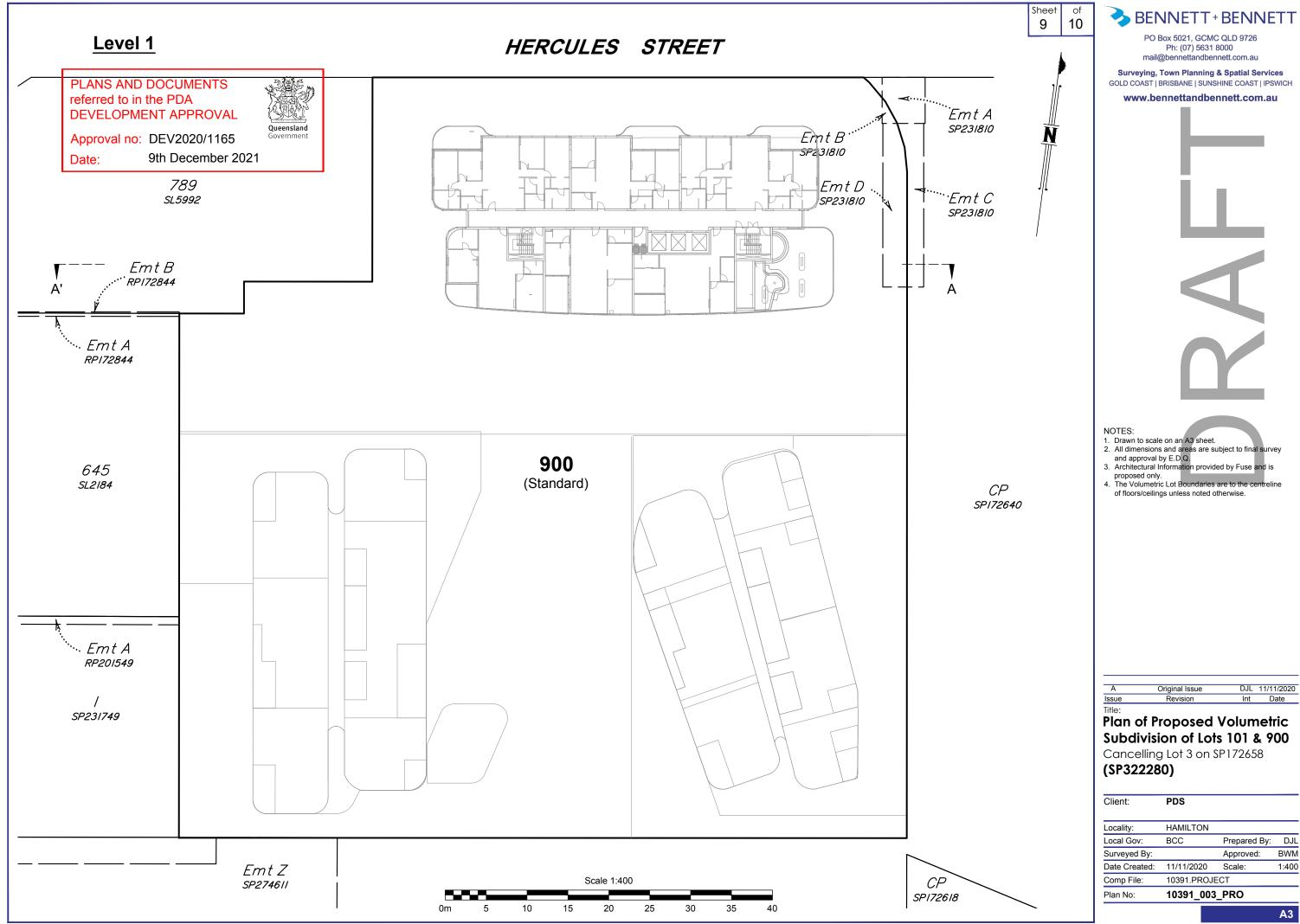


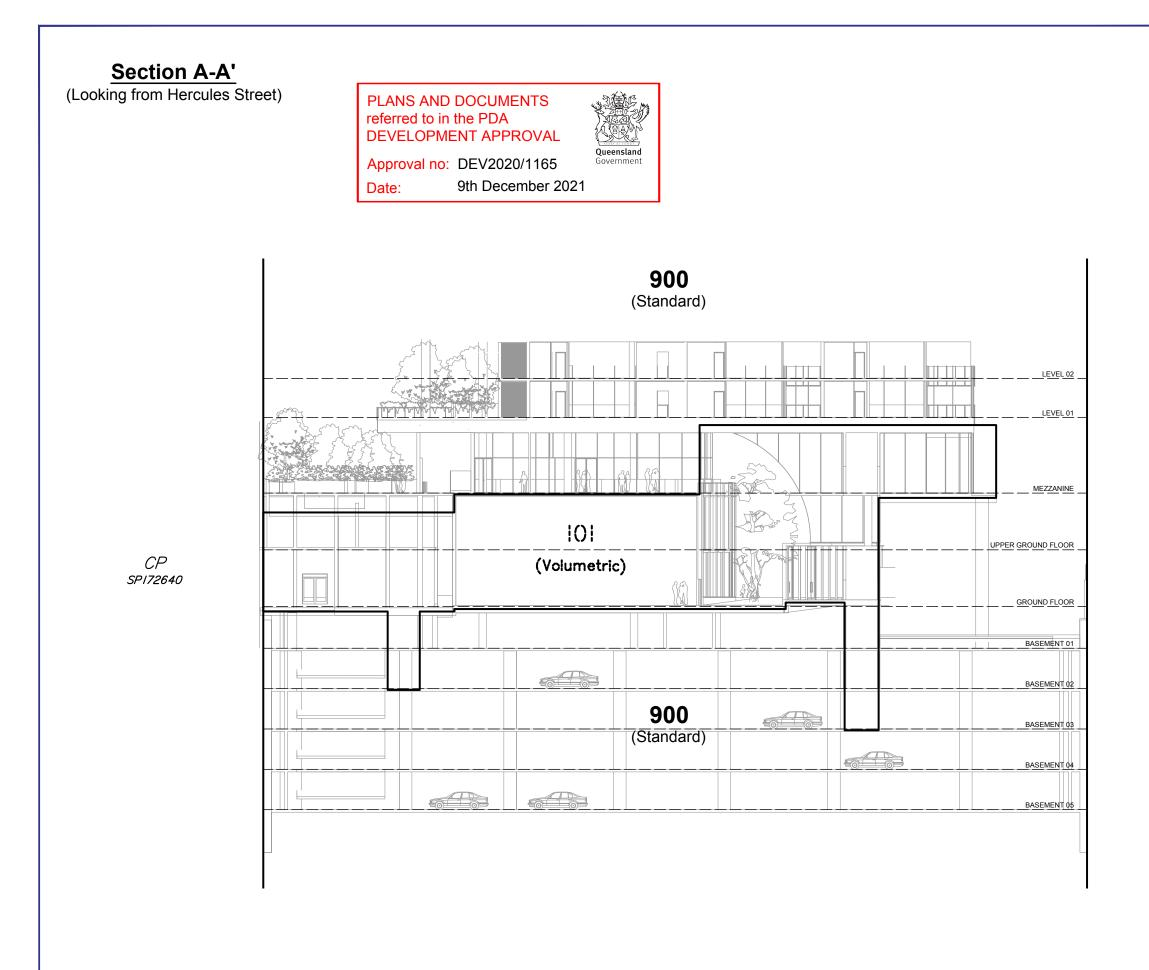


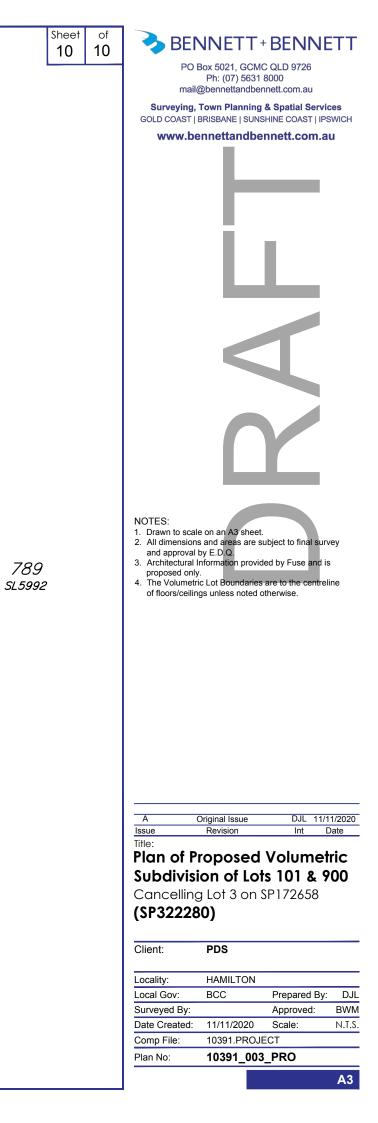


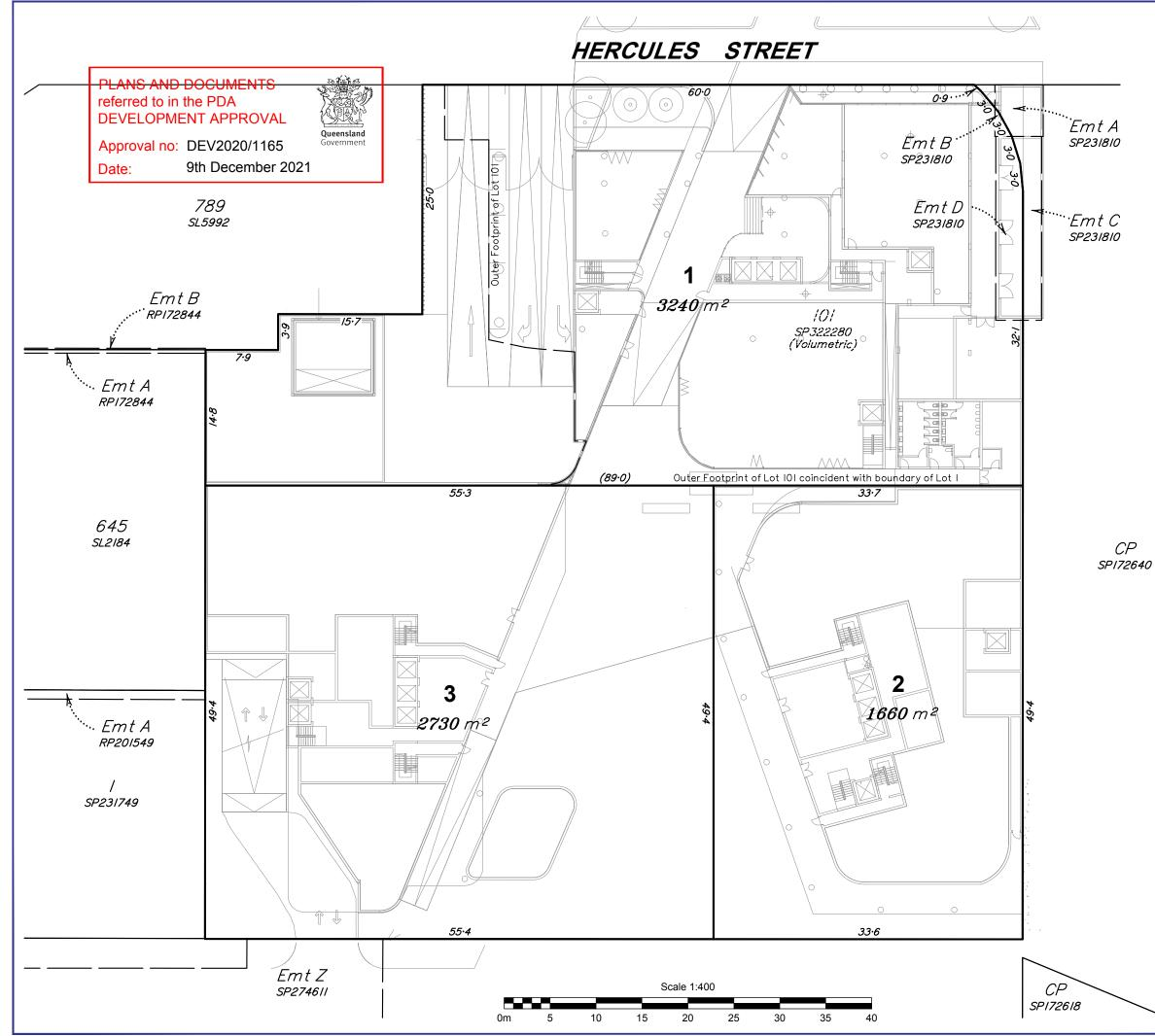












Sheet	of			т.	BENNE	тт
1	1			1.1	DLININL	- 1 1
		PO E			QLD 9726	
		mail@	Ph: (07) bennetta		nett.com.au	
					Spatial Servio	
					INE COAST IPS	
					nett.com.a	
			mettan	ubci	mett.com.a	u
			- 14			
		Note: Volu	motric E	orm	at Lat 101	ic
					ithin Stand	
			nat Lot 1		Inthin Stand	Jaiu
		FOIII	Iat Lut			
			- 14			
					_	
		NOTES:				
		1. Drawn to scale	e on an A3 s	sheet.		
		 All dimensions and approval I 		are su	bject to final surv	/ey
		Architectural I	nformation s			
		only. This info is proposed or		been	provided by Fuse	÷&
			Driginal Issu	e		1/2020
		Issue	Revision		Int [Date
		Title: Plan of P	ronos	bd '	Standard	4
			-			
		Format S				
		Cancelling	-	U Or	1 SP322280	J
		(SP32228	1)			
		Client:	PDS			
		Locality:	HAMILT	ON		
		Local Gov:	BCC		Prepared By:	DJL
		Surveyed By:			Approved:	BWM
		Date Created:	11/11/20		Scale:	1:400
		Comp File:	10391.P			
		Plan No:	10391_	004	PRO	
-						A3

СР