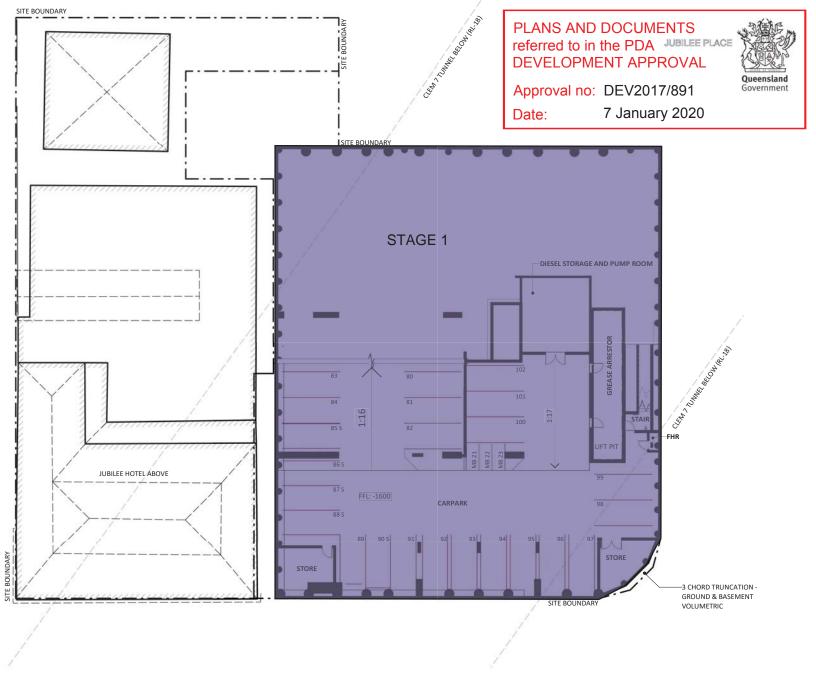
STAGING PLANS SHOWING DEMARCATION BETWEEN STAGE 1 (OFFICE TOWER) AND STAGE 2 (JUBILEE HOTEL): 19 DEC 2019



JGL PROPERTIES

BlightRayner Level 2, 88 Creek Street, Brisbane Old 4000 Ph.39056500 info@blightrayner.com.au Project Name
JUBILEE PLACE
Project Address
470 St Pauls Terrace, Fortitude Valley QLD 4006

Sheet Name
BASEMENT 3

OBJOINT ASSESSMENT 3

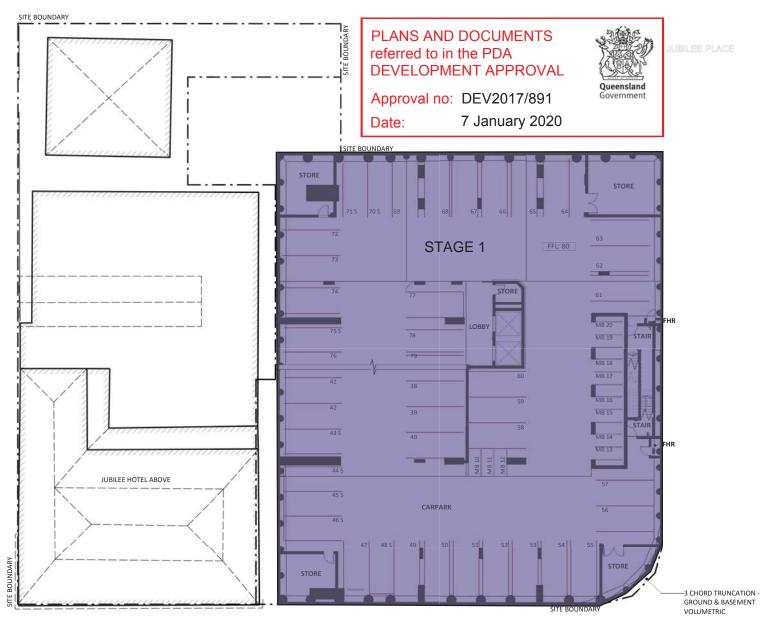
OBJOINT ASSESSMENT AS

oject No.
6008
awing No.
A.06
vision

Date
190528
Drawn by
JC
Checked by
JB

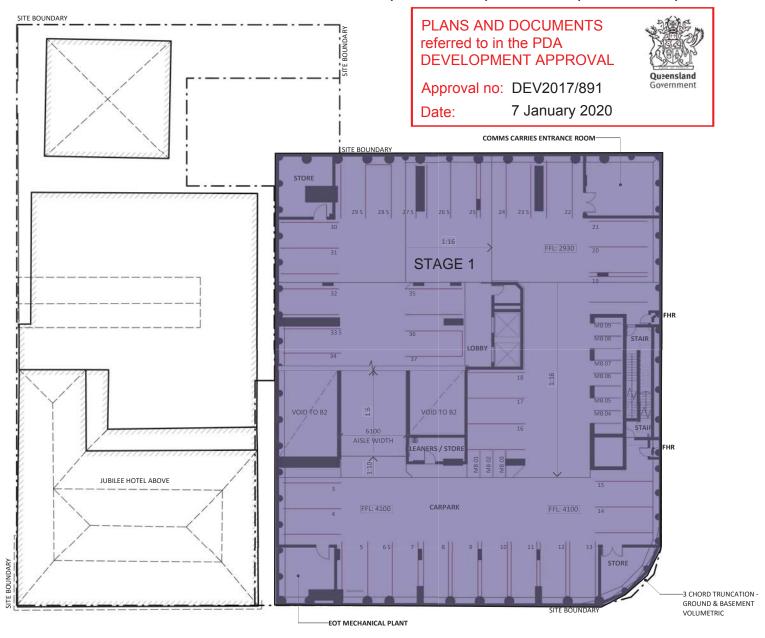
SCALE @A3 1:250

STAGING PLANS SHOWING DEMARCATION BETWEEN STAGE 1 (OFFICE TOWER) AND STAGE 2 (JUBILEE HOTEL): 19 DEC 2019





STAGING PLANS SHOWING DEMARCATION BETWEEN STAGE 1 (OFFICE TOWER) AND STAGE 2 (JUBILEE HOTEL): 19 DEC 2019



STAGING PLANS SHOWING DEMARCATION BETWEEN STAGE 1 (OFFICE TOWER) AND STAGE 2 (JUBILEE HOTEL): 19 DEC 2019 SITE BOUNDARY SITE BOUNDARY PLANS AND DOCUMENTS referred to in the PDA **DEVELOPMENT APPROVAL** Queensland Government Approval no: DEV2017/891 7 January 2020 Date: STORE 2m HIGH WALL -EXISTING CAR PARK TO BE STAGE 1 INE OF TOWER ABOVE REMOVED BOOSTER DRIVEWAY CARPARK & SERVICE > FFL: 7100 ROLLER DOOR GAS METER CUPBOARD OPEN EXISTING CAR PARK TO BE 6100 LOBBY AISLE WIDTH REMOVED ELECTRICAL EQUIPMENT ROOM LOADING DOCK DOCK MANAGER GAS METER CUPBOARD LOBBY BICYCLE MAINTENANCE AIR DROP JUBILEE HOTEL ABOVE EOT ENTRY • STAIR -EXISTING CAR PARK TO BE BULK WATER METER CUPBOARD— (UNDER STAIRS) REMOVED -3 CHORD TRUNCATION -GROUND & BASEMENT SITE BOUNDARY VOLUMETRIC Refer Ground Level Plan for staging associated with Footpath / Verge and Roadworks. ST PAULS TERRACE

JGL PROPERTIES

BlightRayner Level 2, 88 Creek Street, Brisbane Old 4000 Ph.39056500 info@blightrayner.com.au Project Name
JUBILEE PLACE
Project Address
470 St Pauls Terrace, Fortitude Valley QLD 4006

Sheet Name
LOWER GROUND

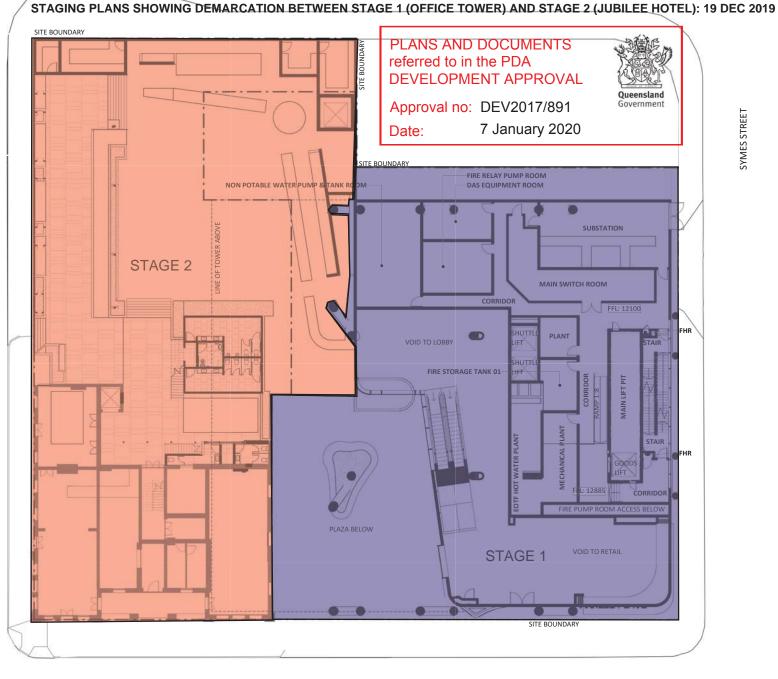
***BLOOF EARLER ASO/ITICLE PTY TO DAY 54 150566

***BLOOF EARLER ASO/ITICLE PTY TO DAY 54 150566

***Day flags and dimensions on the prior to biblication or british. These designs, drawing

A

Date 190516 Drawn by JC Checked by JB SCALE @A3 1:250 0 2 6



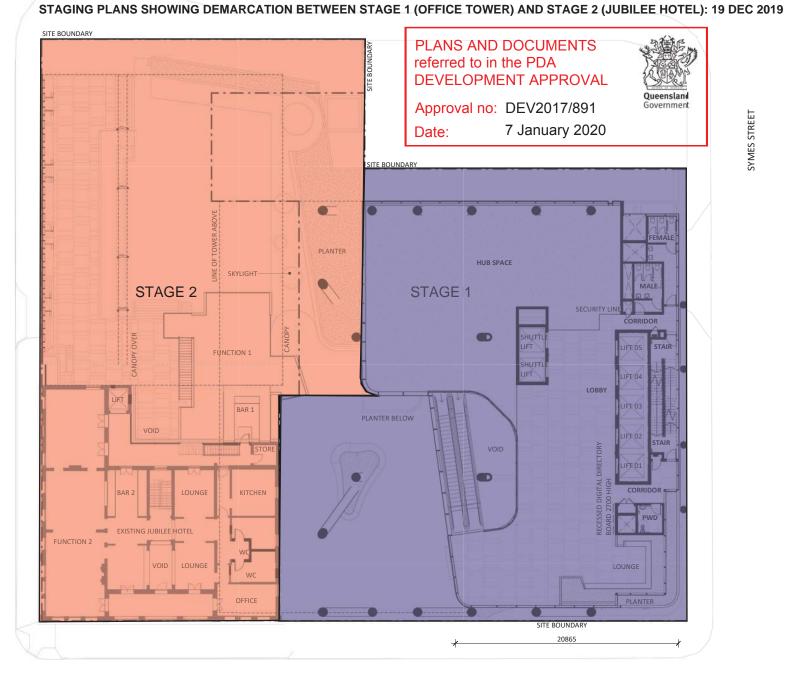
ST PAULS TERRACE

JGL PROPERTIES

190516

SYMES STREET

SCALE @A3 1:250

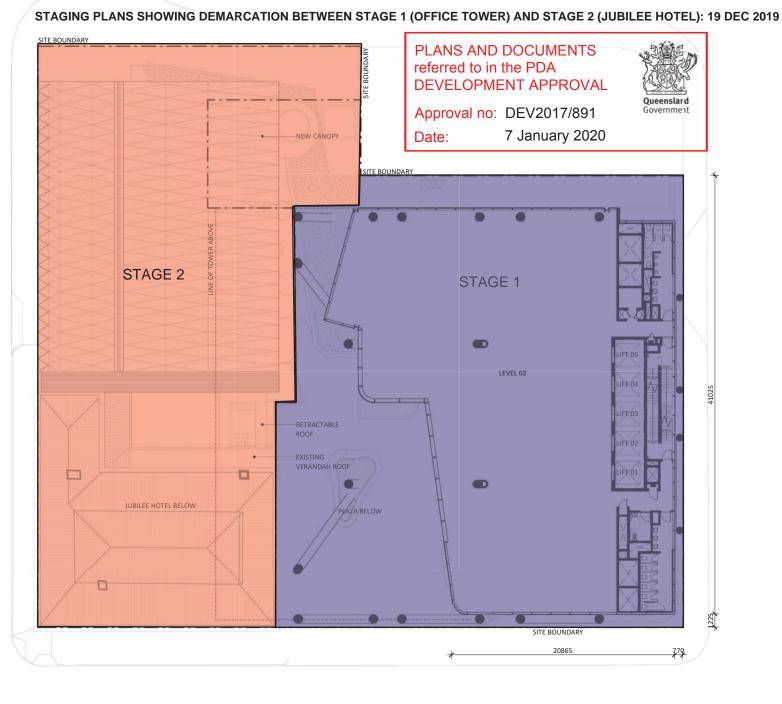


ST PAULS TERRACE

JGL PROPERTIES

SCALE @A3 1:250 190516

SYMES STREET





STAGING PLANS SHOWING DEMARCATION BETWEEN STAGE 1 (OFFICE TOWER) AND STAGE 2 (JUBILEE HOTEL): 19 DEC 2019 SITE BOUNDARY PLANS AND DOCUMENTS SITE BOUNDARY referred to in the PDA **DEVELOPMENT APPROVAL** Approval no: DEV2017/891 7 January 2020 Date: STAGE 1 TERRACE 1 LEVEL 03 • JUBILEE HOTEL BELOW PLAZA BELOW SITE BOUNDARY 21635



STAGING PLANS SHOWING DEMARCATION BETWEEN STAGE 1 (OFFICE TOWER) AND STAGE 2 (JUBILEE HOTEL): 19 DEC 2019 SITE BOUNDARY PLANS AND DOCUMENTS SITE BOUNDARY referred to in the PDA **DEVELOPMENT APPROVAL** Queensland Approval no: DEV2017/891 Government 7 January 2020 Date: SITE BOUNDARY 0.0 . . STAGE 1 . . LIFT 04 OFFICE TYPICAL FLOOR -COMMERCIAL FLOOR JUBILEE HOTEL BELOW SITE BOUNDARY 0.0 SITE BOUNDARY 45695

IGL PROPERTIES

BlightRayner
Level 2, 88 Creek Street, Brisbane Qld 4000
Ph.39056500 info@blightrayner.com.au

Project Name
JUBILEE PLACE
Project Address
470 St Pauls Terrace, Fortitude Valley QLD 4006

