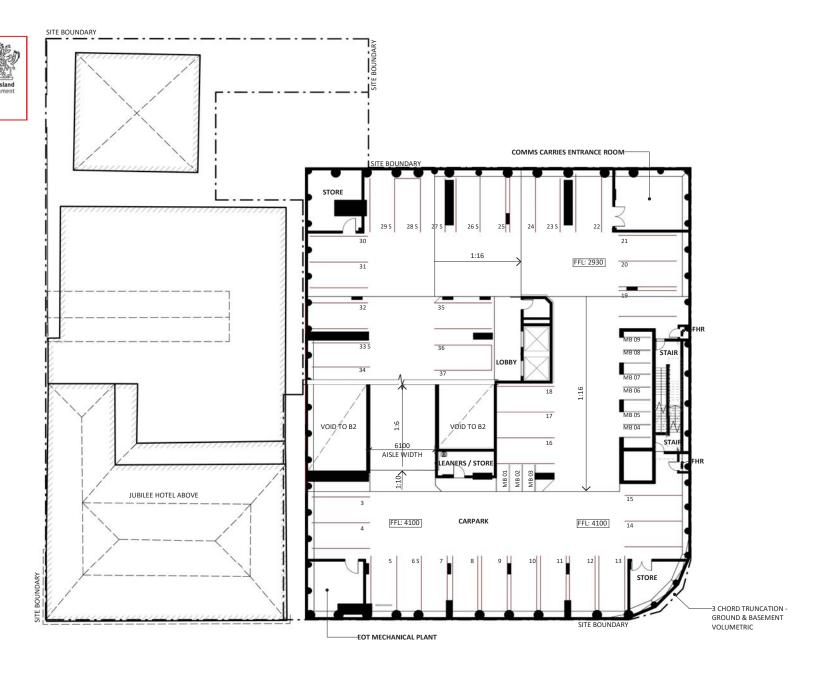
DEVELOPMENT APPROVAL
Approval no: DEV2017/891/3 Queensland Government

Date: 4 July 2019





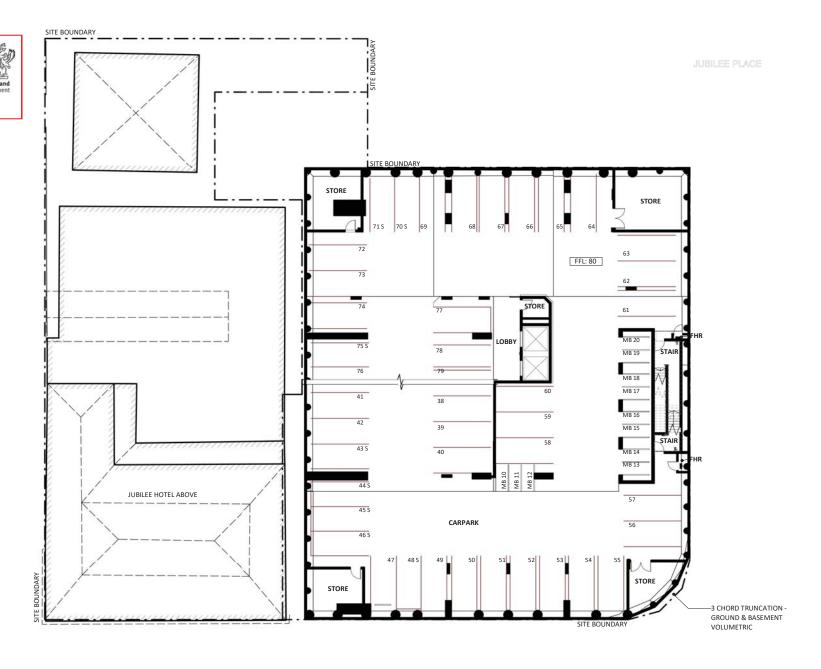






Approval no: DEV2017/891/3 Queensland Government

Date: 4 July 2019





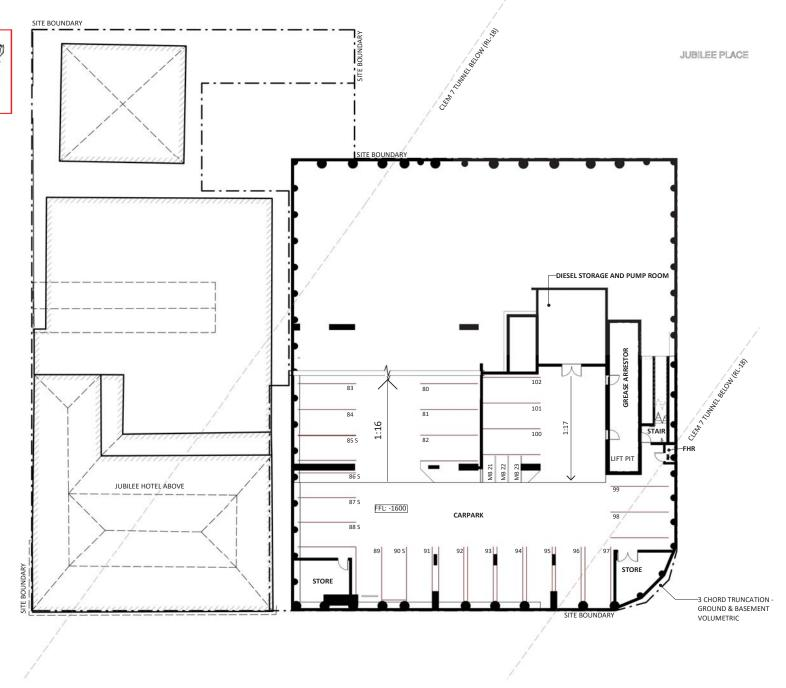






Approval no: DEV2017/891/3 Queensland Government

Date: 4 July 2019




JGL PROPERTIES

BlightRayner Level 2, 88 Creek Street, Brisbane Old 4000 Ph.39056500 info@blightrayner.com.au Project Name
JUBILEE PLACE
Project Address
470 St Pauls Terrace, Fortitude Valley QLD 4006

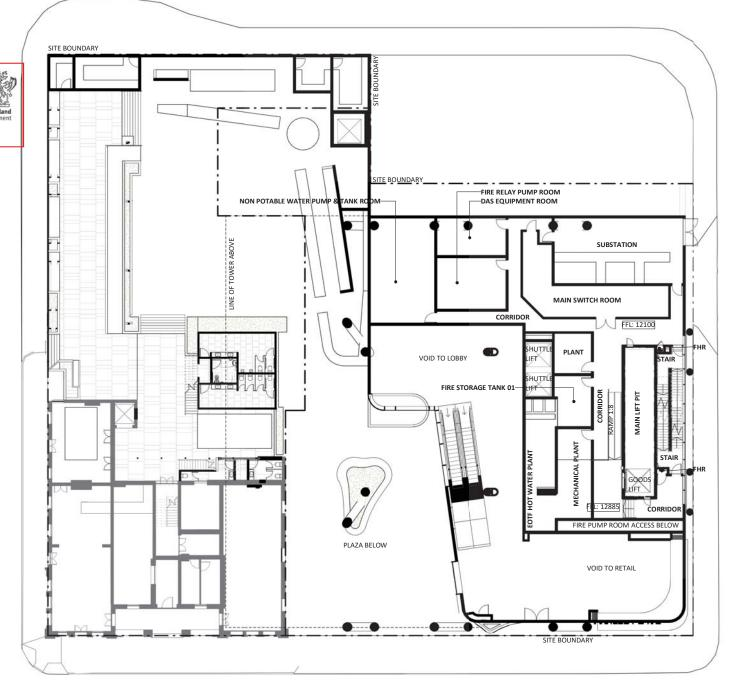
Sheet Name
BASEMENT 3

SINGLE OF ANNIE AMORPHIC TO A CONTROL OF A STATE OF A CONTROL OF A CONTRO



Approval no: DEV2017/891/3 Queensland Government

Date: 4 July 2019



ST PAULS TERRACE

JGL PROPERTIES

BlightRayner
Level 2, 88 Creek Street, Brisbane Old 4000
Ph.39056500 info@blightrayner.com.au

Project Name
JUBILEE PLACE
Project Address
470 St Pauls Terrace, Fortitude Valley QLD 4006

Sheet Name MEZZANINE

GRUGH SAME SAMMINE FIT (TO ACK SLASSING)

DA. O. Redistors

A Redistors on stock of these design, drawing.

A

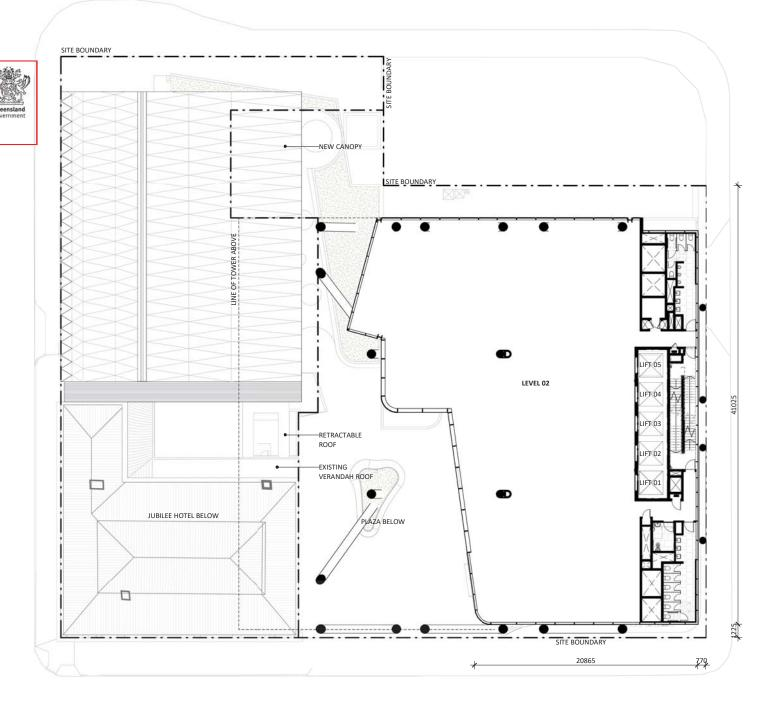
Project No. 16008 190516 19051

SCALE @A3 1:250

16/05/2019 11:20:45 AM

Approval no: DEV2017/891/3 Queensland Government

Date: 4 July 2019



JGL PROPERTIES

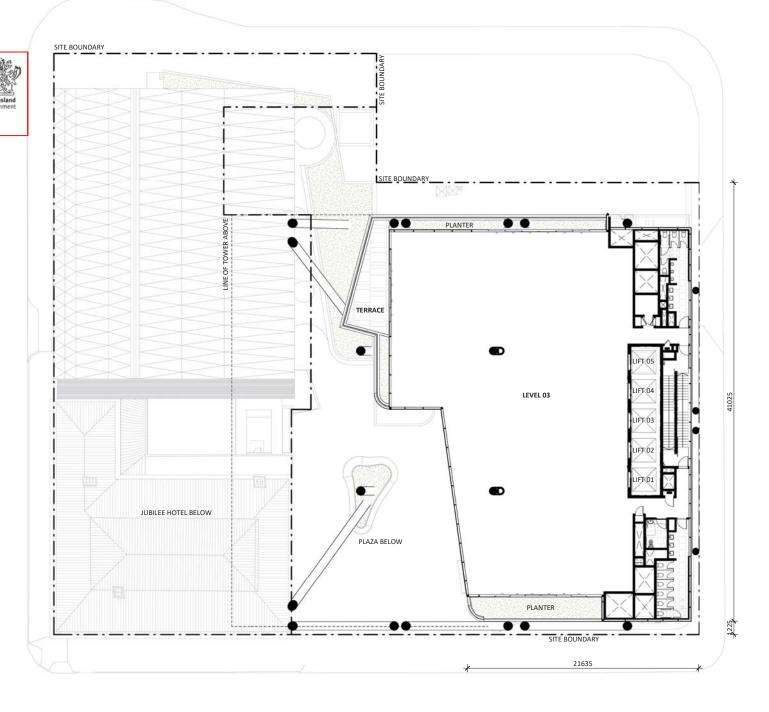






Approval no: DEV2017/891/3 Queensland Government

Date: 4 July 2019



JGL PROPERTIES

BlightRayner Level 2, 88 Creek Street, Brisbane Old 4000 Ph.39056500 info@blightrayner.com.au Project Name
JUBILEE PLACE
Project Address
470 St Pauls Terrace, Fortitude Valley QLD 4006

Sheet Name
LEVEL 3

OBJORNAMEANONICTURE PTYLD AN (ASADOSS)

Observing to No.

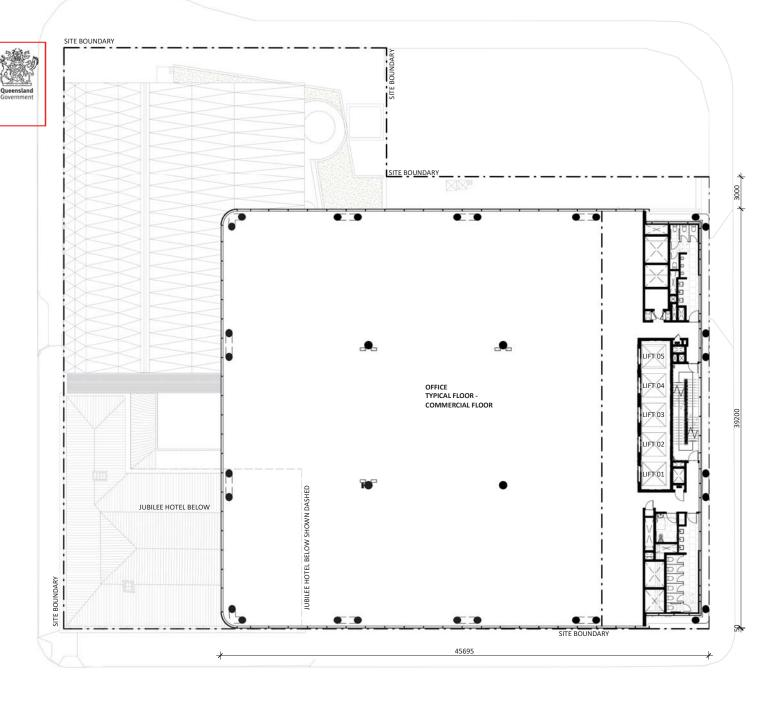
DA. 10

Revision to layer dimensions only those case, Check of dimensions on site prior to indication or untus. These design, dimension on B



Approval no: DEV2017/891/3 Queensland Government

Date: 4 July 2019



JGL PROPERTIES

BlightRayner
Level 2, 88 Creek Street, Brisbane Qld 4000
Ph.39056500 info@blightrayner.com.au

Project Name
JUBILEE PLACE
Project Address
470 St Pauls Terrace, Fortitude Valley QLD 4006

Sheet Name
LEVEL 4-13 (TYPICAL)

OBJOINT RAMME AMOUNT CLUSH PYTUD AND SALESSING
TO be found directions only in found and the prior to federation or status. These designs, direction
And Sheet Name Amount Cluster PYTUD AND SALESSING
To be found directions only in found as a few side and amount on the prior to federation or status. These designs, direction
And Sheet Name
LEVEL 4-13 (TYPICAL)

OBJOINT RAMME AMOUNT CLUSH PYTUD AND SALESSING
TO BE A SHEET TO BE A SH

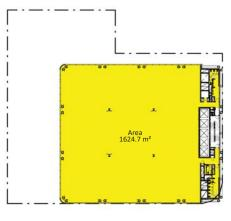
roject No. Date
16008 190516
Prawing No. DA.15
evision JC
Checked by JB

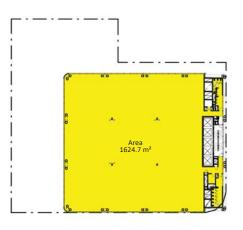


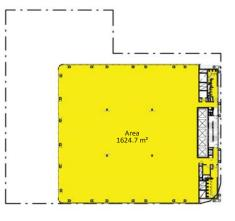
PLANS AND DOCUMENTS referred to in the PDA **DEVELOPMENT APPROVAL** Approval no: DEV2017/891/3 Queensland Government Date: 4 July 2019 Area_03 347.4 m² $\underbrace{ \begin{array}{c|c} 01 & \textbf{LEVEL 01} \\ 40.00 & 1:750 \end{array} }_{}$ ST PAUL'S TERRACE UG UPPER GROUND 40.00 1:750 02 **LEVEL 02** 40.00 1 : 750 Area 1624.7 m² Area 1624.7 m 03 **LEVEL 03** 40.00 1:750 04 **LEVEL 04** 40.00 1:750 05 **LEVEL 05** 40.00 1 : 750 06 **LEVEL 06** 40.00 1:750 Area 1624.7 m² Area 1624.7 m² 07 **LEVEL 07** 40.00 1:750 09 **LEVEL 09** 40.00 1 : 750 10 LEVEL 10 40.00 1 : 750 08 **LEVEL 08** 40.00 1:750 Project No. 16008 Drawing No DA.24 SCALE @A3 1:750 Project Name Sheet Name GROSS FLOOR AREA - UP TO L10 190516 BlightRayner
Level 2, 88 Creek Street, Brisbane Old 4000
Ph.39056500 info@blightrayner.com.au JUBILEE PLACE JGL PROPERTIES

Project Address

470 St Pauls Terrace, Fortitude Valley QLD 4006







Approval no: DEV2017/891/3 Queensland Government

Date: 4 July 2019

1 LEVEL 11 40.00 1 : 750





Area Schedule (DA GFA)	
Area	Level

827.7 m ²	UPPER GROUND
1137.5 m²	LEVEL 01
867.6 m ²	LEVEL 02
750.4 m ²	LEVEL 03
1624.7 m ²	LEVEL 04
1624.7 m ²	LEVEL 05
1624.7 m²	LEVEL 06
1624.7 m²	LEVEL 07
1624.7 m²	LEVEL 08
1624.7 m ²	LEVEL 09
1624.7 m ²	LEVEL 10
1624.7 m ²	LEVEL 11
1624.7 m²	LEVEL 12
1624.7 m ²	LEVEL 13
299.0 m ²	LEVEL 14

20129.7 m²

