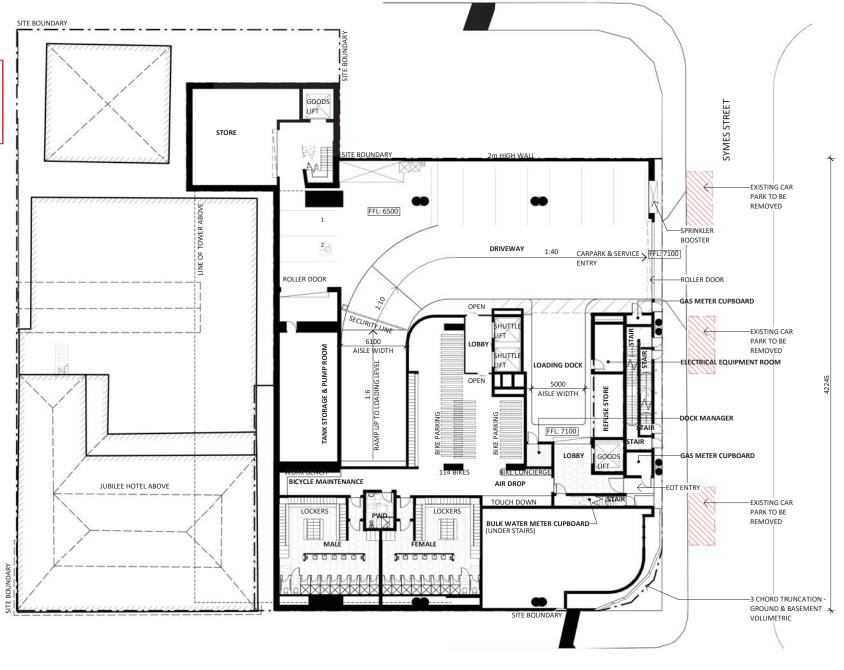


Approval no: DEV2017/891/3 Queensland Government

Date: 4 July 2019



ST PAULS TERRACE

JGL PROPERTIES

BlightRayner Level 2, 88 Creek Street, Brisbane Old 4000 Ph.39056500 info@blightrayner.com.au Project Name
JUBILEE PLACE
Project Address
470St Pauls Terrace, Fortitude Valley QLD 4006

Sheet Name
LOWER GROUND

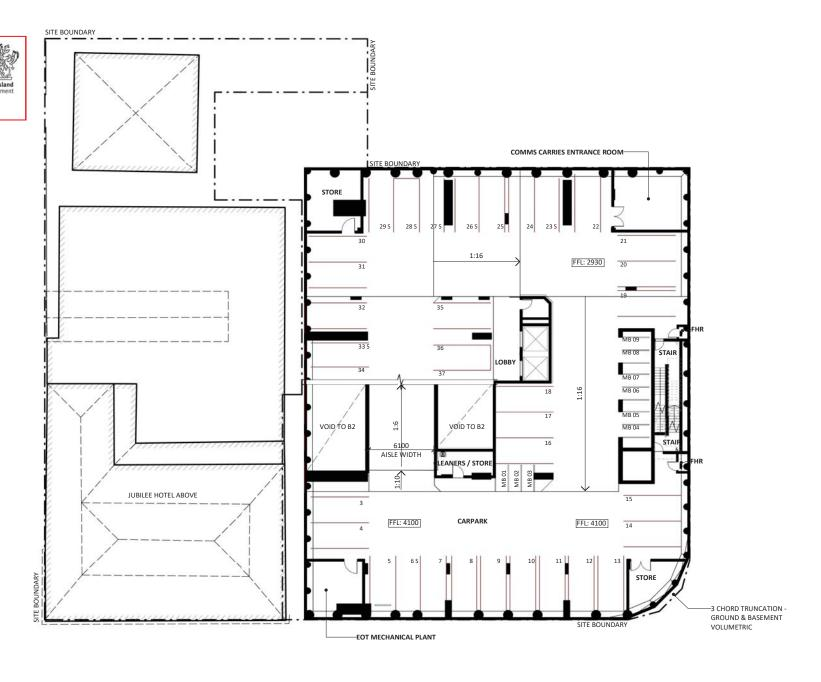
GRIGHT AMERIANCHIC USE STYLD SAN SEASONS

Dearwing No.

DATE:
16008
Derwing No.
DA .03
Derwing No.
DA

Approval no: DEV2017/891/3 Queensland Government

Date: 4 July 2019





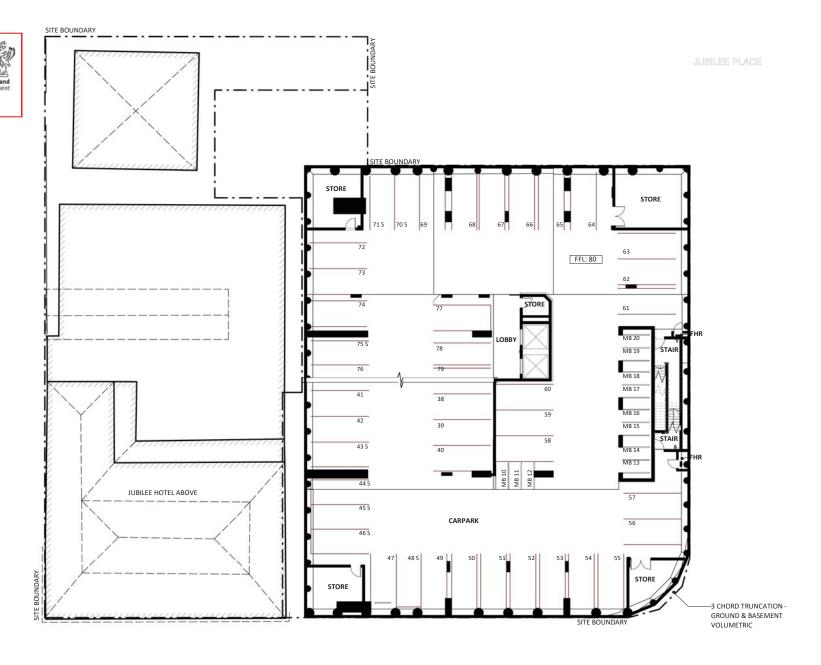






Approval no: DEV2017/891/3 Queensland Government

Date: 4 July 2019





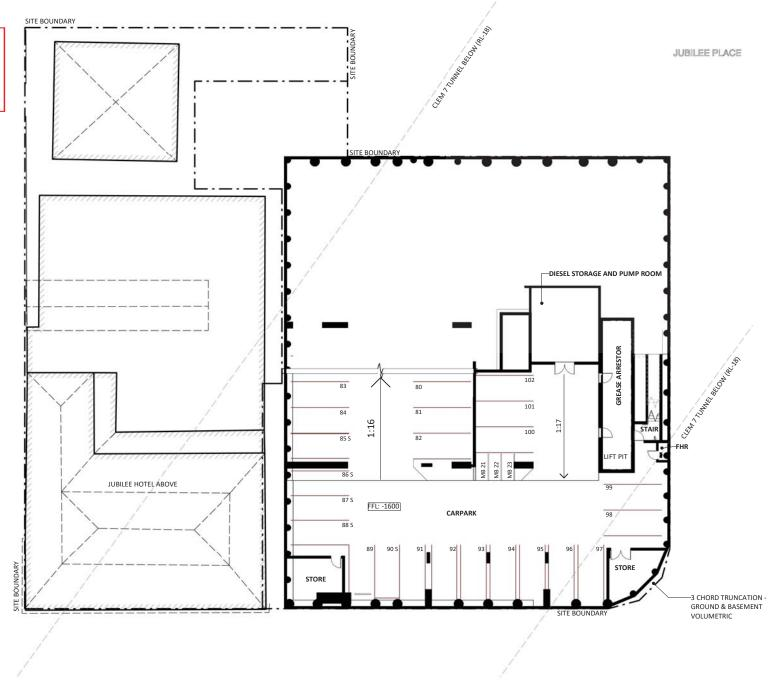






Approval no: DEV2017/891/3 Queensland Government

Date: 4 July 2019



JGL PROPERTIES

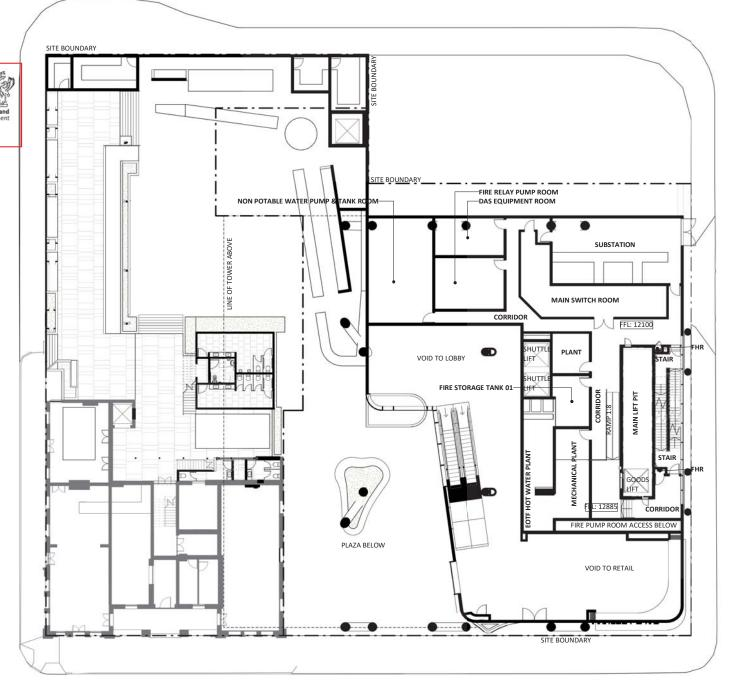
BlightRayner Level 2, 88 Creek Street, Brisbane Old 4000 Ph.39056500 info@blightrayner.com.au Project Name
JUBILEE PLACE
Project Address
470 St Pauls Terrace, Fortitude Valley QLD 4006

Sheet Name
BASEMENT 3

SINGLE OF ANNIE AMORPHIC TO A CONTROL OF A STATE OF A CONTROL OF A CONTRO

Approval no: DEV2017/891/3 Queensland Government

Date: 4 July 2019



ST PAULS TERRACE

JGL PROPERTIES

BlightRayner
Level 2, 88 Creek Street, Brisbane Old 4000
Ph.39056500 info@blightrayner.com.au

Project Name
JUBILEE PLACE
Project Address
470 St Pauls Terrace, Fortitude Valley QLD 4006

Sheet Name
MEZZANINE

GRADIOT SANDEASONITICIDE FYT LTD ACH SLASSISSISS

Use figand dismancianous only, To cost static Check all dismensions on site prior to bibliocation or setout. These designs, dismange
A

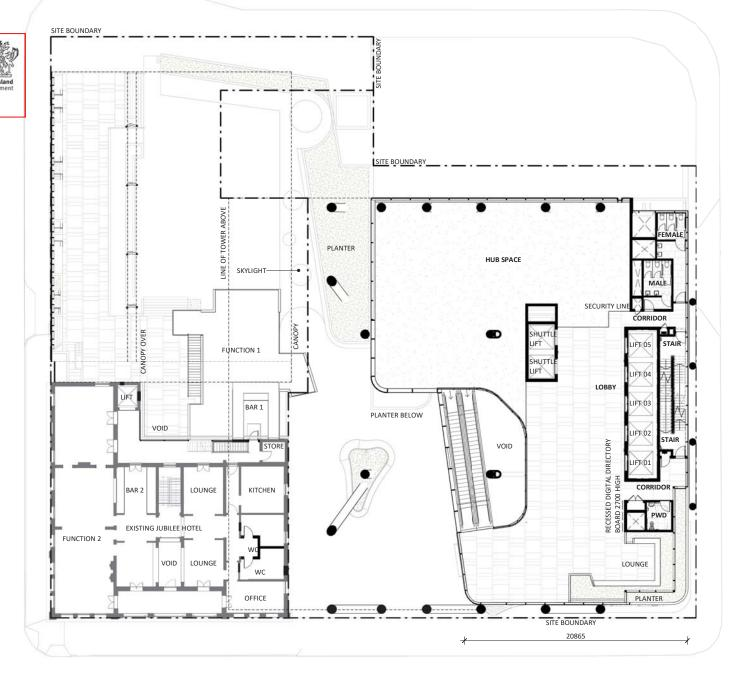
Project No. 16008 190516 19051

SCALE @A3 1:250

16/05/2019 11:20:45 AM

Approval no: DEV2017/891/3 Queensland Government

Date: 4 July 2019



ST PAULS TERRACE

JGL PROPERTIES

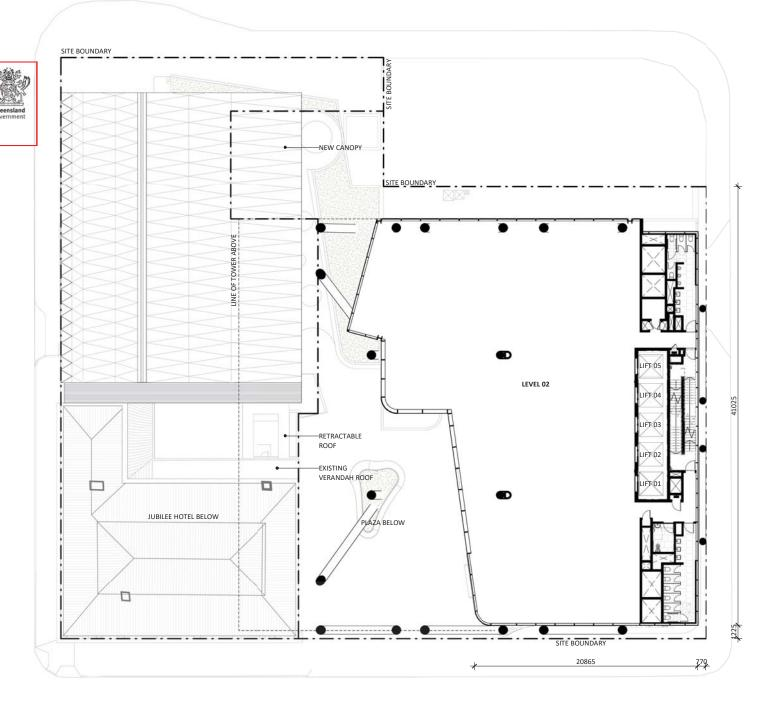
BlightRayner
Level 2, 88 Creek Street, Brisbane Old 4000
Ph.39056500 info@blightrayner.com.au

Project Name JUBILEE PLACE Project Address 470 St Pauls Terrace, Fortitude Valley QLD 4006 Sheet Name LEVEL 1 Project No. 16008 Drawing No. DA.08 Revision

190516

Approval no: DEV2017/891/3 Queensland Government

Date: 4 July 2019



JGL PROPERTIES

BlightRayner Level 2, 88 Creek Street, Brisbane Old 4000 Ph.39056500 info@blightrayner.com.au Project Name
JUBILEE PLACE
Project Address
470 St Pauls Terrace, Fortitude Valley QLD 4006

Sheet Name
LEVEL 2

OBJOINT ARMS AMOUNT ON A SALESSESS

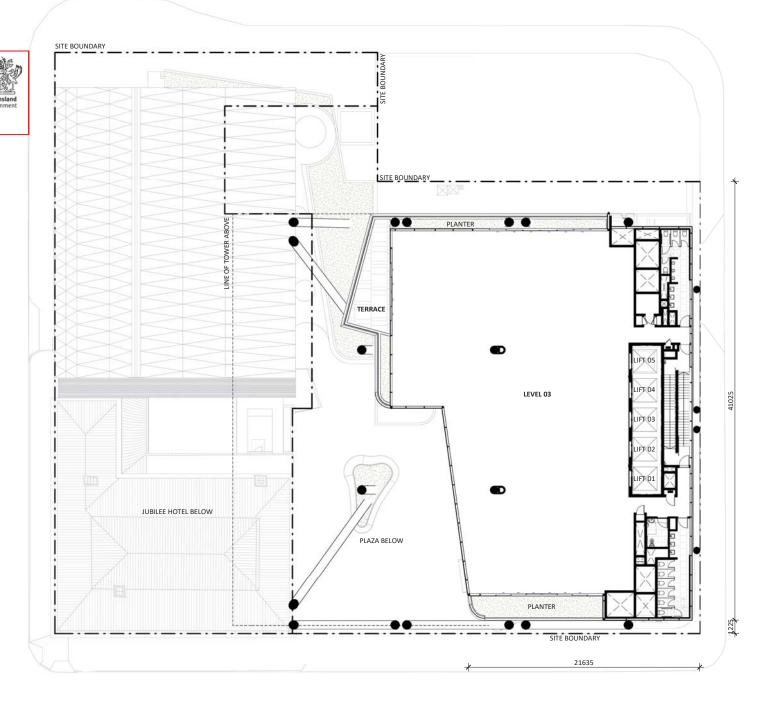
OB log of ARMS AMOUNT ON A SALESSESS

Out Signed dissessions only, Door sale, Check all dissessions on site prior to belonction or settled. These design, disselber



Approval no: DEV2017/891/3 Queensland Government

Date: 4 July 2019

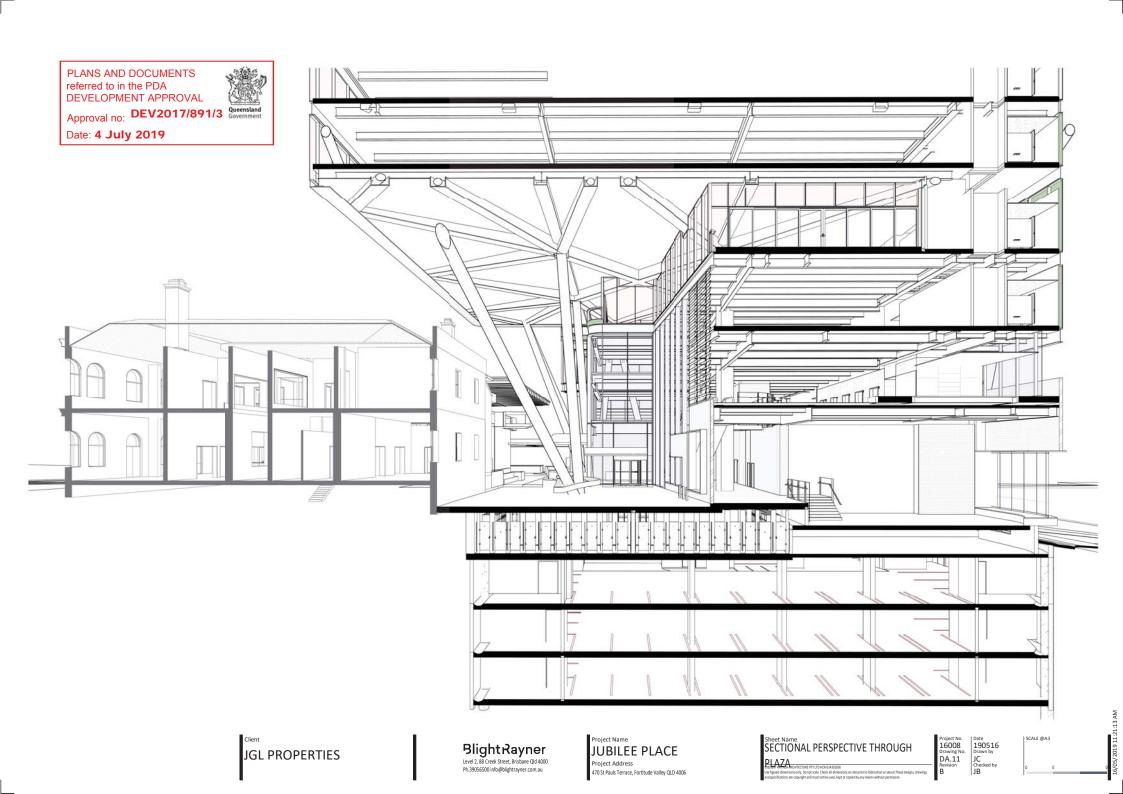


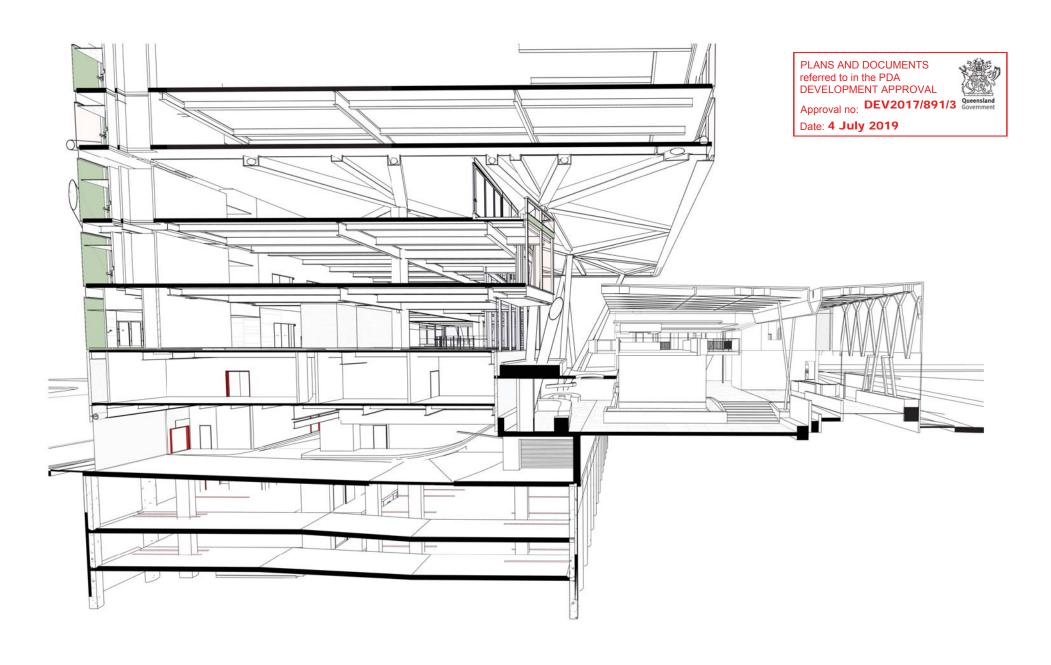
JGL PROPERTIES

BlightRayner Level 2, 88 Creek Street, Brisbane Old 4000 Ph.39056500 info@blightrayner.com.au Project Name
JUBILEE PLACE
Project Address
470 St Pauls Terrace, Fortitude Valley QLD 4006



Date 190516 1: 250 1: 250 JC (hecked by JB





JGL PROPERTIES

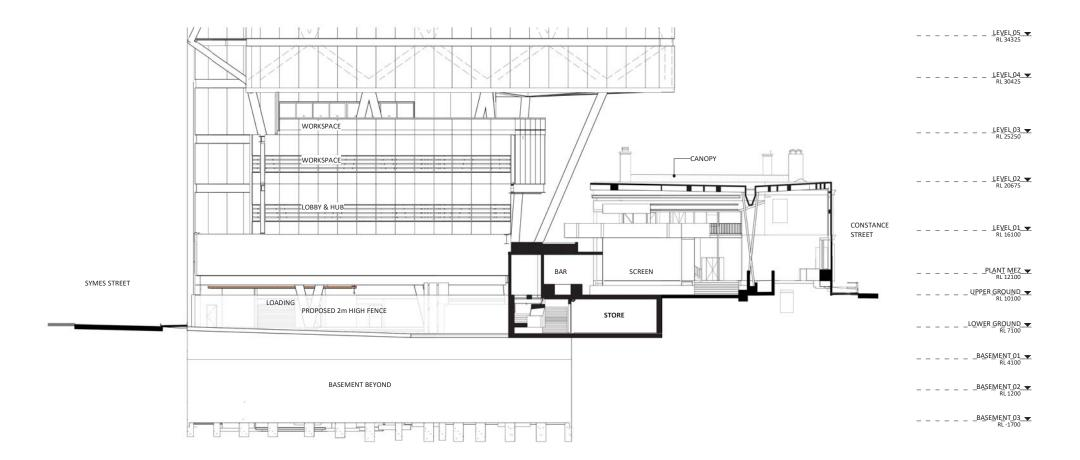
BlightRayner
Level 2, 88 Creek Street, Brisbane Old 4000
Ph.39056500 info@blightrayner.com.au

Project Name
JUBILEE PLACE Project Address 470 St Pauls Terrace, Fortitude Valley QLD 4006 Sheet Name
SECTIONAL PERSPECTIVE THROUGH

Project No. 16008 Drawing No. DA.12 Revision B 190516 Drawn by JC Checked by JB

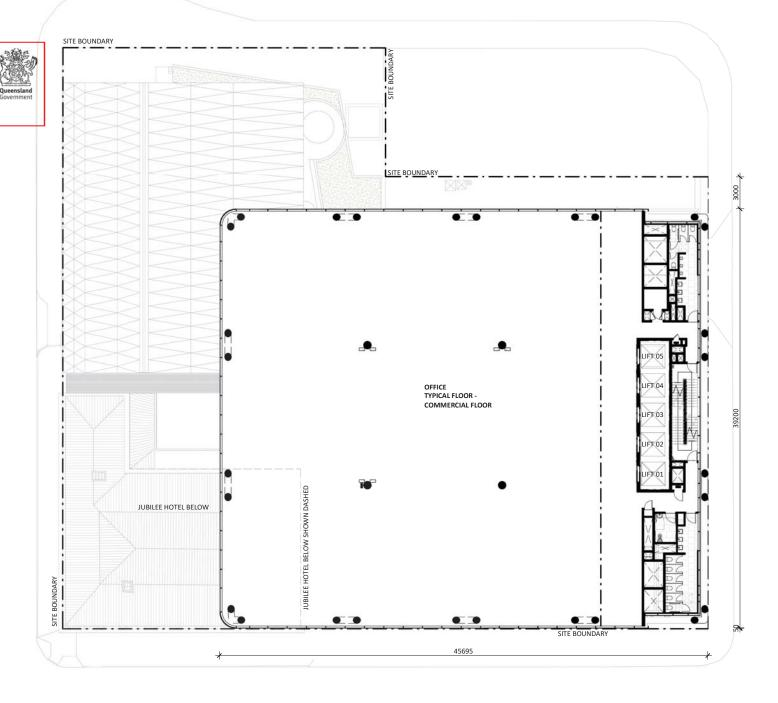


Date: 4 July 2019



Approval no: DEV2017/891/3 Queensland Government

Date: 4 July 2019



JGL PROPERTIES

BlightRayner
Level 2, 88 Creek Street, Brisbane Old 4000
Ph.39056500 info@blightrayner.com.au

Project Name JUBILEE PLACE Project Address 470 St Pauls Terrace, Fortitude Valley QLD 4006 Sheet Name LEVEL 4-13 (TYPICAL)

Project No. 16008 Drawing No. DA.15 Revision 190516 Drawn by JC Checked by JB



SITE BOUNDARY PLANS AND DOCUMENTS referred to in the PDA DEVELOPMENT APPROVAL Approval no: DEV2017/891/3 Queensland Government Date: 4 July 2019 SITE BOUNDARY AHU PLANT CORRIDOR Subject to BLEED WATER TREATMENT PLANT Compliance ssessment as ROOF TERRACE per Condition 28 JUBILEE HOTEL BELOW AHU PLANT AMENDED IN RED By: K McGill Date: 4/07/19 44340 Project No. 16008 Drawing No. DA.16 Project Name Sheet Name LEVEL 14 ROOF TERRACE BlightRayner
Level 2, 88 Creek Street, Brisbane Old 4000
Ph.39056500 info@blightrayner.com.au JUBILEE PLACE JGL PROPERTIES

Project Address

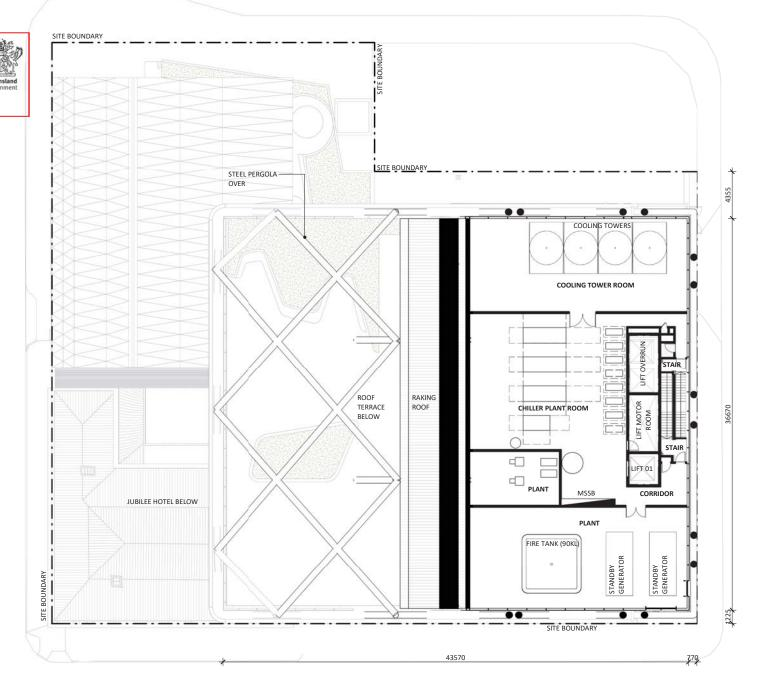
470 St Pauls Terrace, Fortitude Valley QLD 4006

SCALE @A3 1:250

190516

Approval no: DEV2017/891/3 Queensland Government

Date: 4 July 2019




JGL PROPERTIES

BlightRayner
Level 2, 88 Creek Street, Brisbane Qld 4000
Ph.39056500 info@blightrayner.com.au

Project Name
JUBILEE PLACE
Project Address
470 St Pauls Terrace, Fortitude Valley QLD 4006

Sheet Name
LEVEL 15 PLANT

Comparison of the Com



Approval no: DEV2017/891/3 Queensland Government

Date: 4 July 2019

Rev Description Date By Client JGL PROPERTIES WATPAC


BlightRayner
Levil 3, 18 Crest Street, Enlabard QE 4000
99.33000500 inling Shightrayner zonn au

Project Name
JUBILEE PLACE
JUBILEE PLACE
470 St Pauls Terrace, Fortitude Valley QLD 4006

| Sheet Name | BUILDING SECTION | 16008 | 190516 | (#A1 1:250 | DA:18 | 1.2 | 1.2 | 1.2 | 1.2 | 1.2 | 1.2 | 1.2 | 1.2 | 1.2 | 1.2 | 1.2 | 1.2 | 1.2 | 1.2 | 1.2 | 1.2 | 1.2 | 1.2 | 1.2 | 1.2 | 1.2 | 1.2 | 1.2 | 1.2 | 1.2 | 1.2 | 1.2 | 1.2 | 1.2 | 1.2 | 1.2 | 1.2 | 1.2 | 1.2 | 1.2 | 1.2 | 1.2 | 1.2 | 1.2 | 1.2 | 1.2 | 1.2 | 1.2 | 1.2 | 1.2 | 1.2 | 1.2 | 1.2 | 1.2 | 1.2 | 1.2 | 1.2 | 1.2 | 1.2 | 1.2 | 1.2 | 1.2 | 1.2 | 1.2 | 1.2 | 1.2 | 1.2 | 1.2 | 1.2 | 1.2 | 1.2 | 1.2 | 1.2 | 1.2 | 1.2 | 1.2 | 1.2 | 1.2 | 1.2 | 1.2 | 1.2 | 1.2 | 1.2 | 1.2 | 1.2 | 1.2 | 1.2 | 1.2 | 1.2 | 1.2 | 1.2 | 1.2 | 1.2 | 1.2 | 1.2 | 1.2 | 1.2 | 1.2 | 1.2 | 1.2 | 1.2 | 1.2 | 1.2 | 1.2 | 1.2 | 1.2 | 1.2 | 1.2 | 1.2 | 1.2 | 1.2 | 1.2 | 1.2 | 1.2 | 1.2 | 1.2 | 1.2 | 1.2 | 1.2 | 1.2 | 1.2 | 1.2 | 1.2 | 1.2 | 1.2 | 1.2 | 1.2 | 1.2 | 1.2 | 1.2 | 1.2 | 1.2 | 1.2 | 1.2 | 1.2 | 1.2 | 1.2 | 1.2 | 1.2 | 1.2 | 1.2 | 1.2 | 1.2 | 1.2 | 1.2 | 1.2 | 1.2 | 1.2 | 1.2 | 1.2 | 1.2 | 1.2 | 1.2 | 1.2 | 1.2 | 1.2 | 1.2 | 1.2 | 1.2 | 1.2 | 1.2 | 1.2 | 1.2 | 1.2 | 1.2 | 1.2 | 1.2 | 1.2 | 1.2 | 1.2 | 1.2 | 1.2 | 1.2 | 1.2 | 1.2 | 1.2 | 1.2 | 1.2 | 1.2 | 1.2 | 1.2 | 1.2 | 1.2 | 1.2 | 1.2 | 1.2 | 1.2 | 1.2 | 1.2 | 1.2 | 1.2 | 1.2 | 1.2 | 1.2 | 1.2 | 1.2 | 1.2 | 1.2 | 1.2 | 1.2 | 1.2 | 1.2 | 1.2 | 1.2 | 1.2 | 1.2 | 1.2 | 1.2 | 1.2 | 1.2 | 1.2 | 1.2 | 1.2 | 1.2 | 1.2 | 1.2 | 1.2 | 1.2 | 1.2 | 1.2 | 1.2 | 1.2 | 1.2 | 1.2 | 1.2 | 1.2 | 1.2 | 1.2 | 1.2 | 1.2 | 1.2 | 1.2 | 1.2 | 1.2 | 1.2 | 1.2 | 1.2 | 1.2 | 1.2 | 1.2 | 1.2 | 1.2 | 1.2 | 1.2 | 1.2 | 1.2 | 1.2 | 1.2 | 1.2 | 1.2 | 1.2 | 1.2 | 1.2 | 1.2 | 1.2 | 1.2 | 1.2 | 1.2 | 1.2 | 1.2 | 1.2 | 1.2 | 1.2 | 1.2 | 1.2 | 1.2 | 1.2 | 1.2 | 1.2 | 1.2 | 1.2 | 1.2 | 1.2 | 1.2 | 1.2 | 1.2 | 1.2 | 1.2 | 1.2 | 1.2 | 1.2 | 1.2 | 1.2 | 1.2 | 1.2 | 1.2 | 1.2 | 1.2 | 1.2 | 1.2 | 1.2 | 1.2 | 1.2 | 1.2 | 1.2 | 1.2 | 1.2 | 1.2 | 1.2 | 1.2 | 1.2 | 1.2 | 1.2 | 1.2 | 1.2 | 1.2 | 1.2 | 1.2 | 1.2 | 1.2 | 1.2 | 1.2 | 1.2 | 1.2 | 1.2 | 1.2 | 1.2 | 1.2 | 1.2 | 1.2 | 1.2 | 1.2 | 1.2 | 1.2 | 1.2 | 1.2 | 1.2 | 1.2 | 1.2 | 1.2 | 1.2 | 1.2 | 1.2 | 1.2 |

Approval no: DEV2017/891/3 Queensland Government

Date: 4 July 2019




ST PAULS TERRACE ELEVATION A 20.03 1:250








BASEMENT 01\_▼ \_\_\_\_\_BASEMENT 02 ▼ RL 1200 \_ \_ \_ \_\_BASEMENT\_03\_▼ Project Name
JUBILEE PLACE Sheet Name
ST PAUL'S ELEVATION Project No. 16008 Drawing No. DA.19 Revision A 190516 @A1 1:250 @A3 1:500 JUBILEE PLACE 470 St Pauls Terrace, Fortitude Valley QLD 4006




\_\_\_\_\_PLANT MEZ\_w UPPER GROUND ▼ RL 10100 \_\_\_\_LQWER GROUND\_▼



Date: 4 July 2019





BREWERS STREET ELEVATION A
1:250

2 SYMES STREET ELEVATION A 1:250

Rev Description Date By Client

JGL PROPERTIES
WATPAC

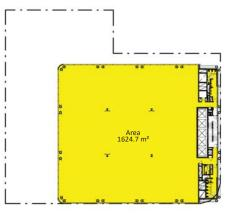
BlightRayner
Levil 3, 18 Crest Street, Enlabard QE 4000
99.33000500 inling Shightrayner zonn au

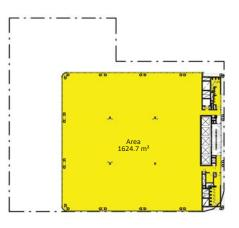
Project Name
JUBILEE PLACE
JUBILEE PLACE
470'St Pauls Terrace, Fortitude Valley QLD 4006

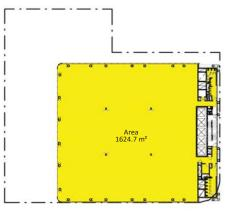
PLANS AND DOCUMENTS referred to in the PDA **DEVELOPMENT APPROVAL** Approval no: DEV2017/891/3 Queensland Government Date: 4 July 2019 Area\_03 347.4 m<sup>2</sup>  $\underbrace{ \begin{array}{c|c} 01 & \textbf{LEVEL 01} \\ 40.00 & 1:750 \end{array} }_{}$ ST PAUL'S TERRACE UG UPPER GROUND 40.00 1:750 02 **LEVEL 02** 40.00 1 : 750 Area 1624.7 m² Area 1624.7 m 03 **LEVEL 03** 40.00 1:750 04 **LEVEL 04** 40.00 1:750 05 **LEVEL 05** 40.00 1 : 750 06 **LEVEL 06** 40.00 1:750 Area 1624.7 m<sup>2</sup> Area 1624.7 m² 07 **LEVEL 07** 40.00 1 : 750 09 **LEVEL 09** 40.00 1 : 750 10 LEVEL 10 40.00 1 : 750 08 **LEVEL 08** 40.00 1:750 Project No. 16008 Drawing No DA.24 SCALE @A3 1:750 Project Name Sheet Name GROSS FLOOR AREA - UP TO L10 190516 BlightRayner
Level 2, 88 Creek Street, Brisbane Old 4000
Ph.39056500 info@blightrayner.com.au JUBILEE PLACE JGL PROPERTIES

Project Address

470 St Pauls Terrace, Fortitude Valley QLD 4006







Approval no: DEV2017/891/3 Queensland Government

Date: 4 July 2019

1 LEVEL 11 10.00 1:750

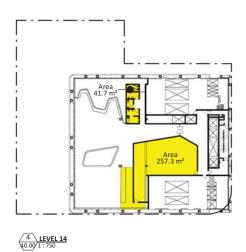




Area Schedule (DA GFA)	
Area	Level

827.7 m <sup>2</sup>	UPPER GROUND
1137.5 m²	LEVEL 01
867.6 m <sup>2</sup>	LEVEL 02
750.4 m <sup>2</sup>	LEVEL 03
1624.7 m <sup>2</sup>	LEVEL 04
1624.7 m <sup>2</sup>	LEVEL 05
1624.7 m²	LEVEL 06
1624.7 m²	LEVEL 07
1624.7 m <sup>2</sup>	LEVEL 08
1624.7 m <sup>2</sup>	LEVEL 09
1624.7 m <sup>2</sup>	LEVEL 10
1624.7 m²	LEVEL 11
1624.7 m <sup>2</sup>	LEVEL 12
1624.7 m <sup>2</sup>	LEVEL 13
299.0 m <sup>2</sup>	LEVEL 14

20129.7 m<sup>2</sup>



JGL PROPERTIES







Project No. 16008 Drawing No. DA.25 Revision A Date 190516 Drawn by CL Checked by JB



