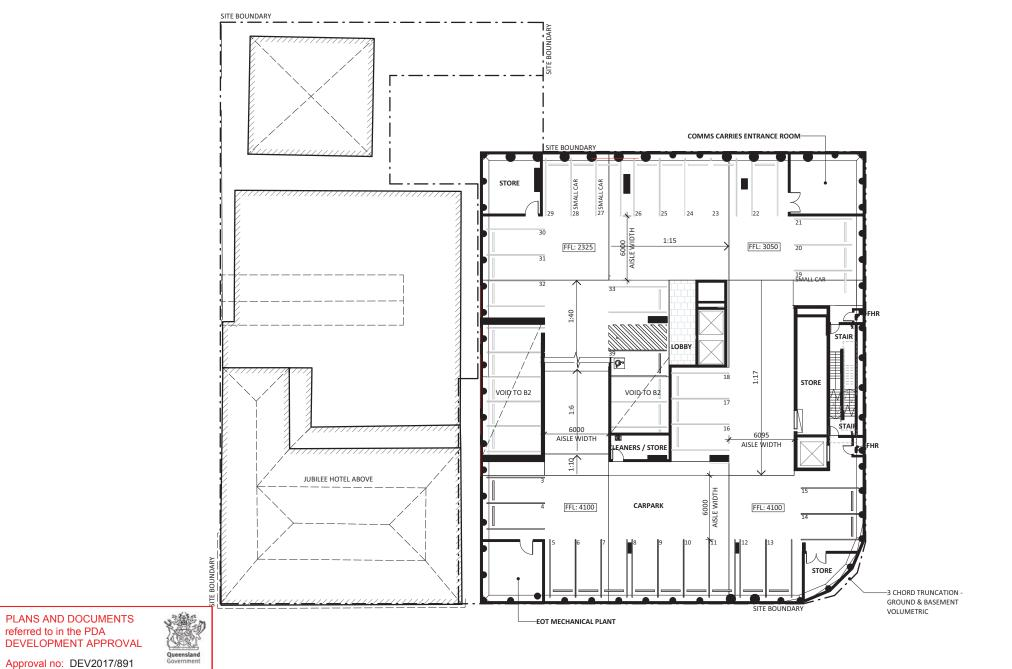


## **BASEMENT1**



1:250@A3 0 2 4 6

referred to in the PDA

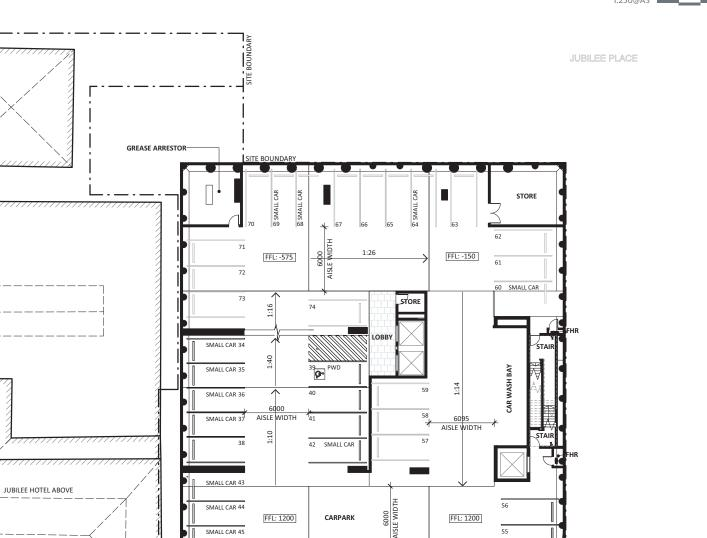
Date:

22 November 2018

## **BASEMENT 2**

SITE BOUNDARY





SMALL CAR 45

STORE

55

SITE BOUNDARY

STOR

52

PLANS AND DOCUMENTS referred to in the PDA DEVELOPMENT APPROVAL Queensland Government Approval no: DEV2017/891 22 November 2018 Date:

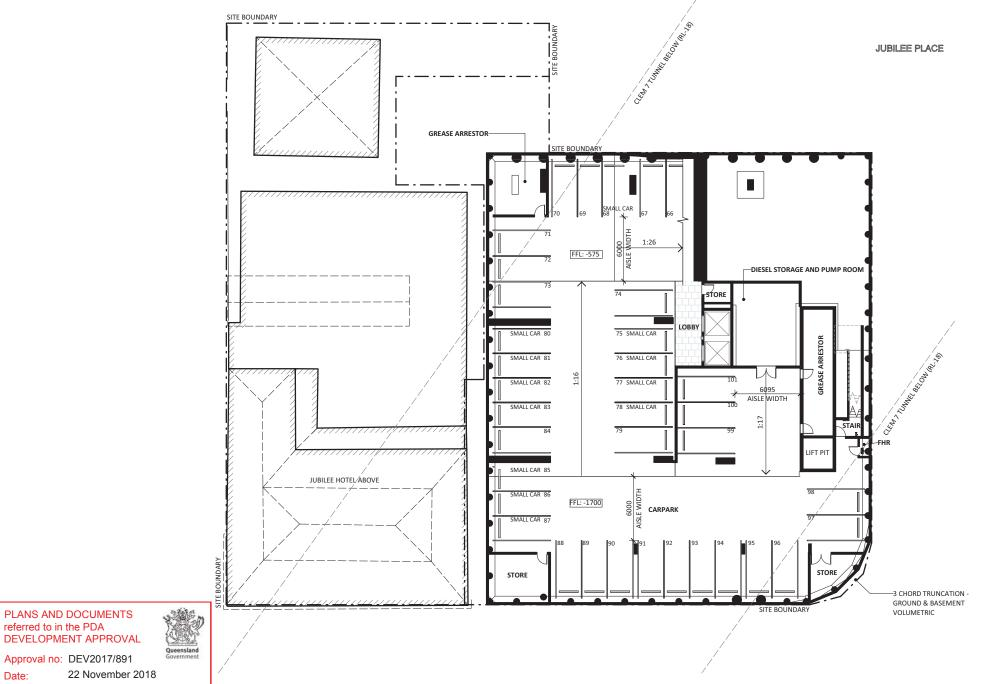
õ

-3 CHORD TRUNCATION -GROUND & BASEMENT

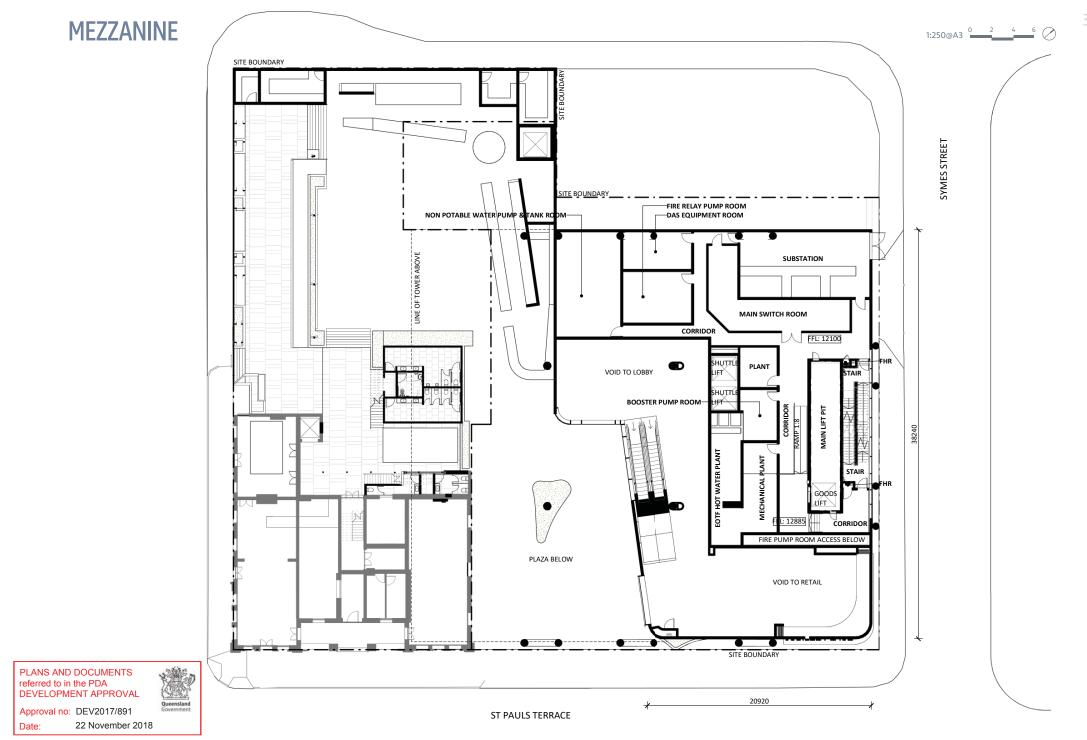
VOLUMETRIC

#### **BASEMENT 2 EXTENSION**



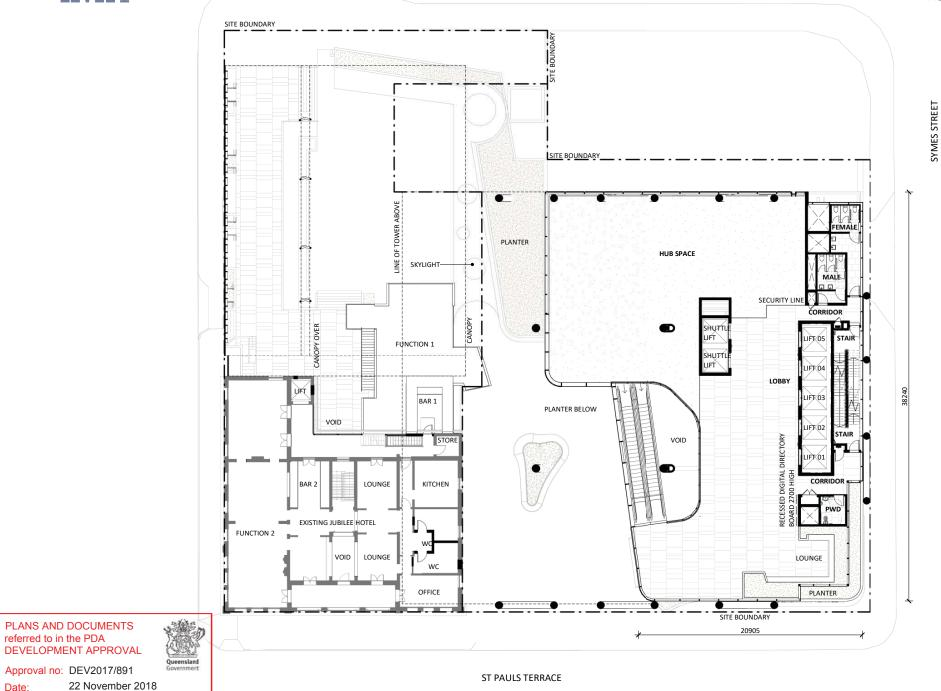


referred to in the PDA



## LEVEL 1



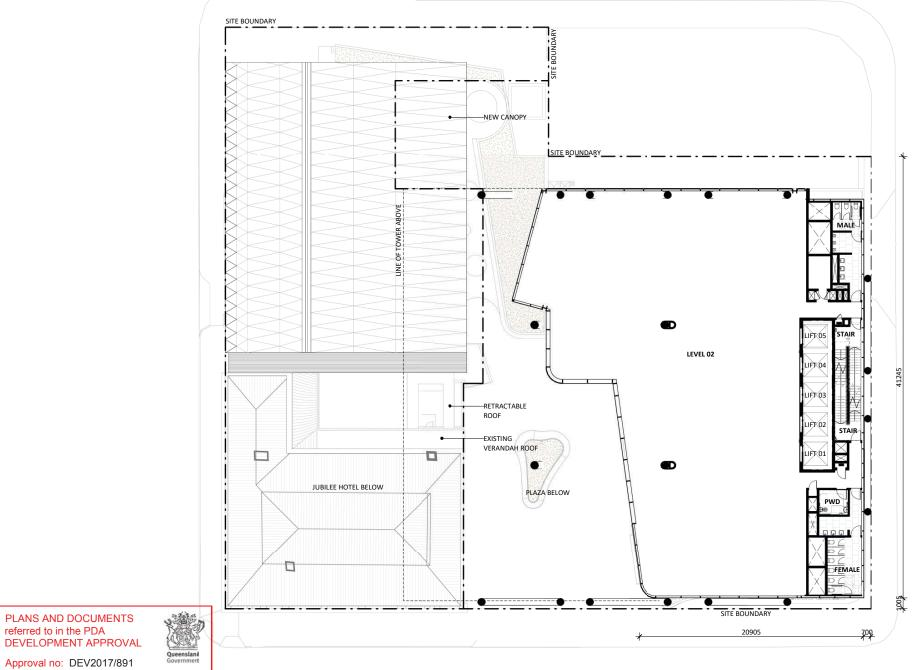


referred to in the PDA

## LEVEL 2

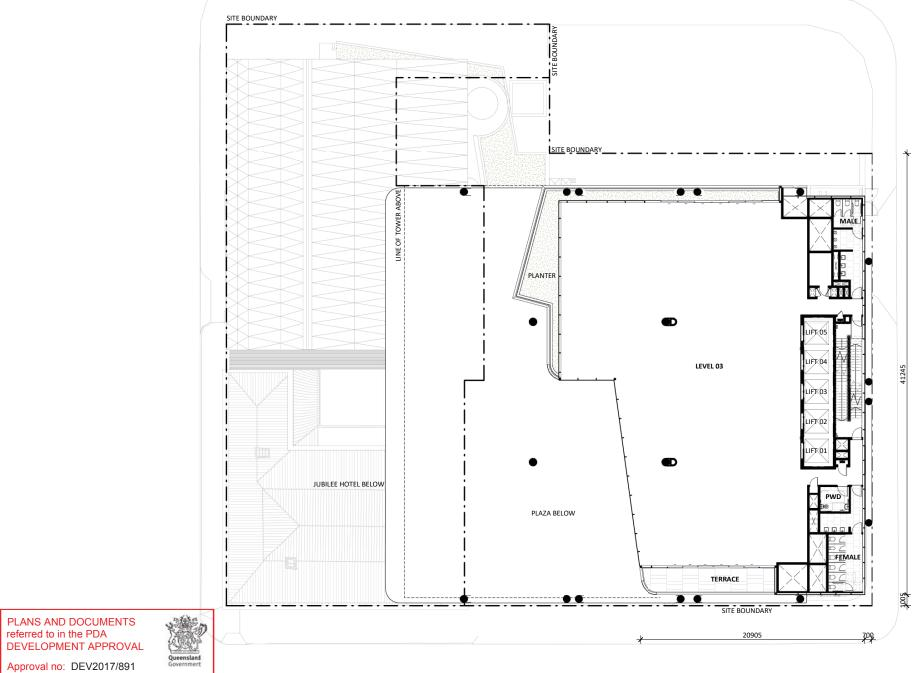


34



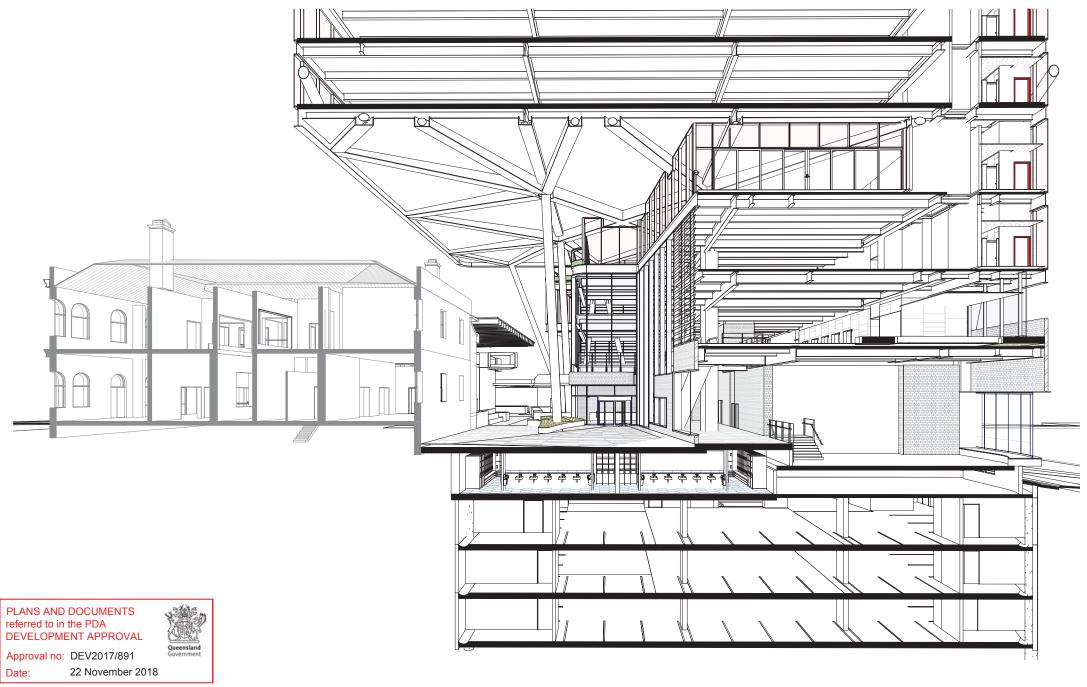
22 November 2018

## LEVEL 3

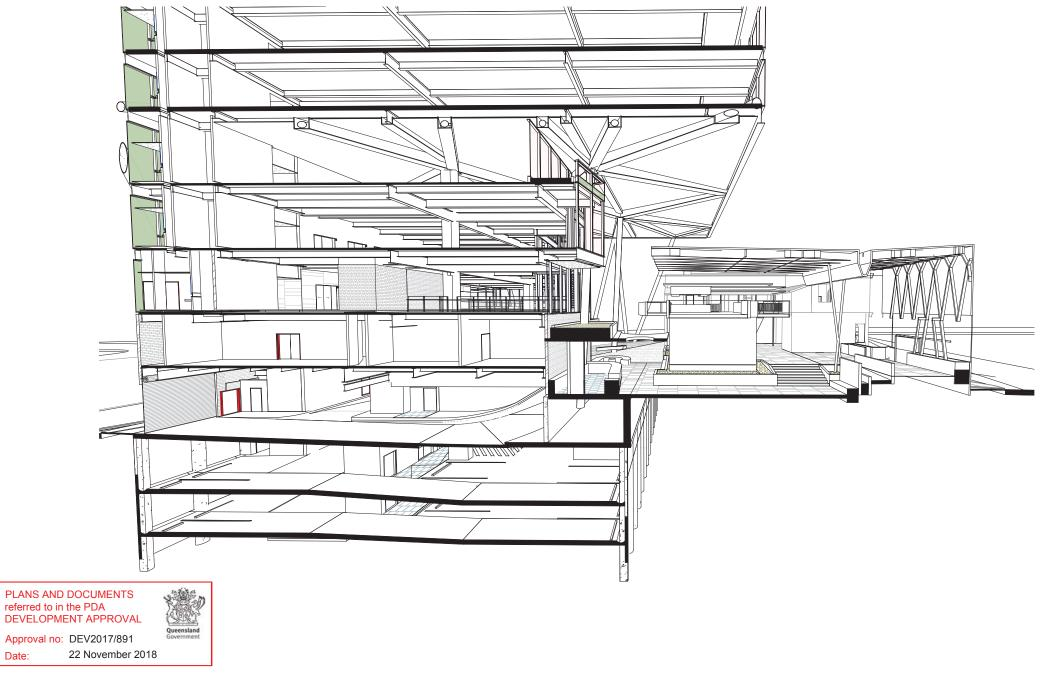


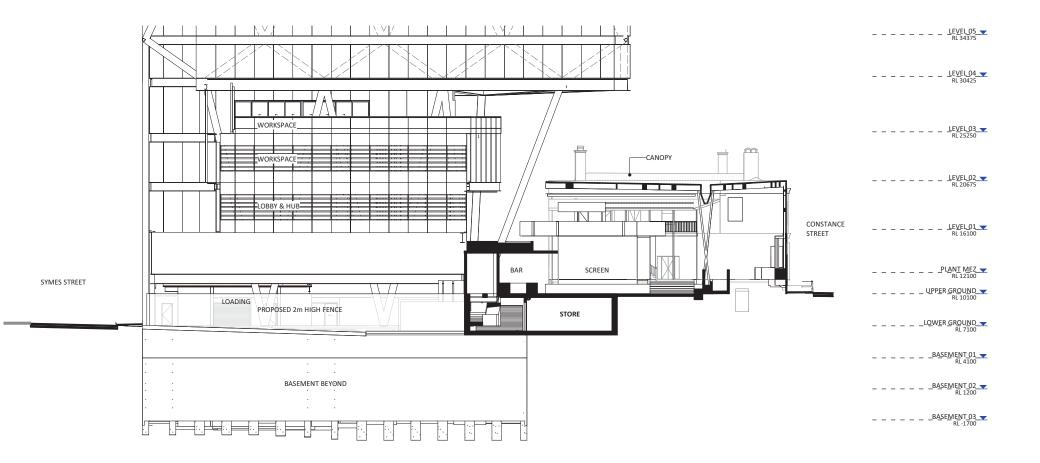
22 November 2018

## SECTIONAL PERSPECTIVE THROUGH PLAZA



### SECTIONAL PERSPECTIVE THROUGH JUBILEE



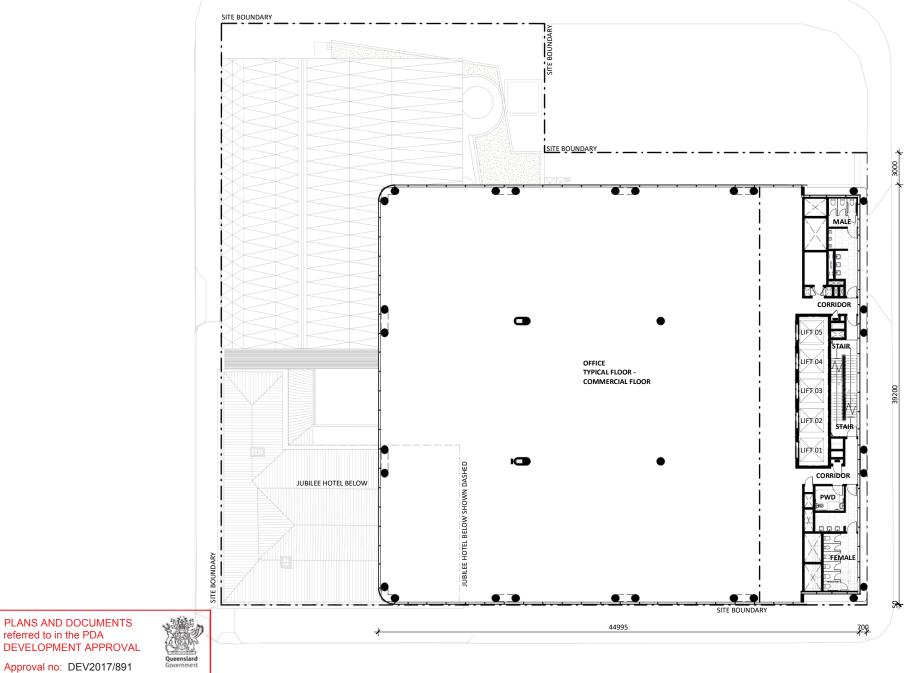




JUBILEE PLACE ARCHITECTURAL CHANGE APPLICATION REV C | 07.11.2018

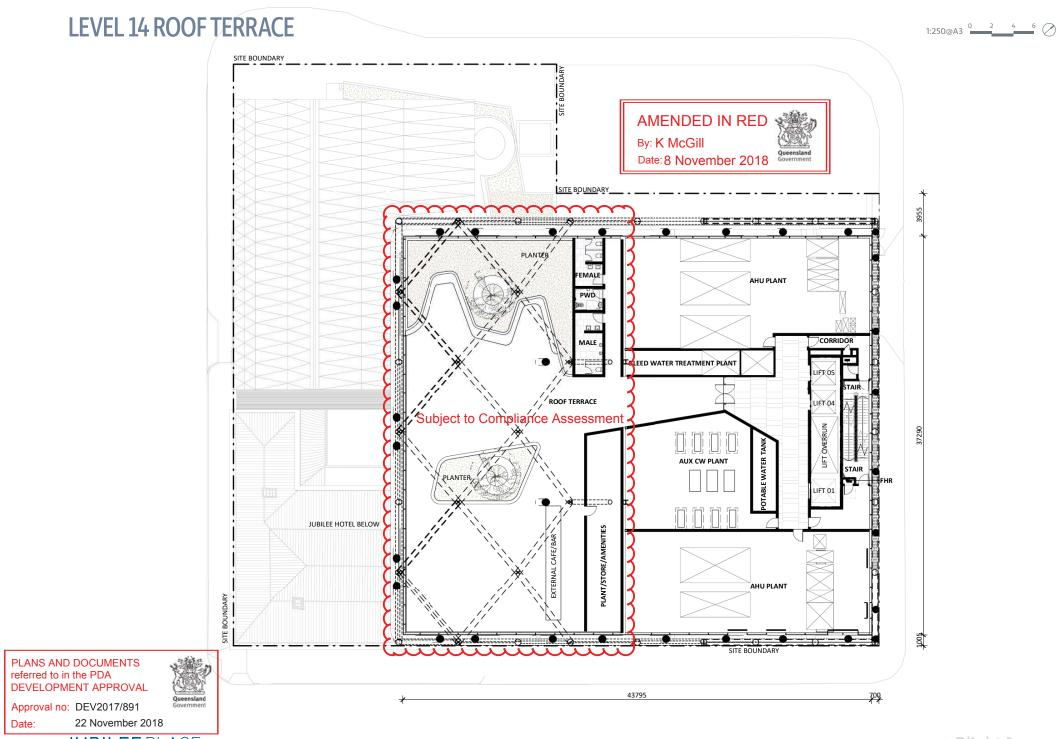
1:250@A3 0 2 4 6

# LEVEL 4-13 (TYPICAL)

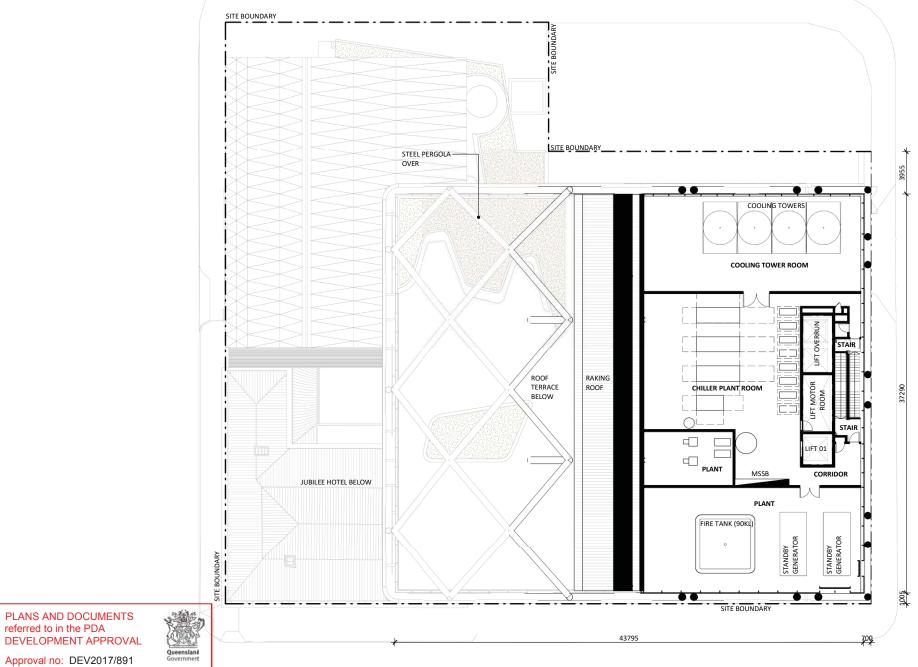


JUBILEE PLACE ARCHITECTURAL CHANGE APPLICATION REV C | 07.11.2018

22 November 2018



## **LEVEL 15 PLANT**




referred to in the PDA

Date:

22 November 2018

### **BUILDING SECTION**





PLANS AND DOCUMENTS referred to in the PDA DEVELOPMENT APPROVAL Queensland Approval no: DEV2017/891 Government

Date:


22 November 2018


JUBILEE PLACE ARCHITECTURAL CHANGE APPLICATION REVC | 07.11.2018

1 AND

1:500@A3 0 5 10 15





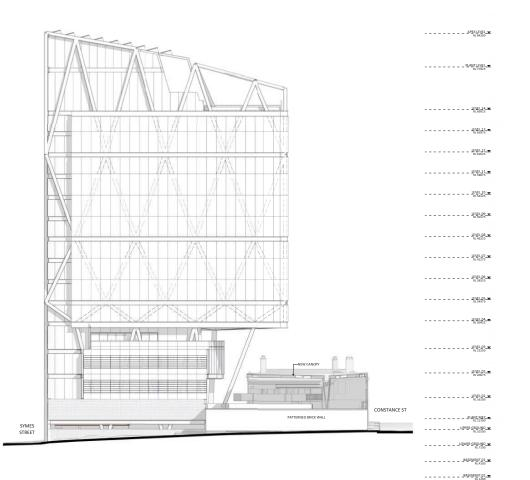



**CONSTANCE STREET ELEVATION** 











PLANS AND DOCUMENTS referred to in the PDA **DEVELOPMENT APPROVAL** Queensland Government Approval no: DEV2017/891 22 November 2018 Date:

#### SYMES STREET ELEVATION

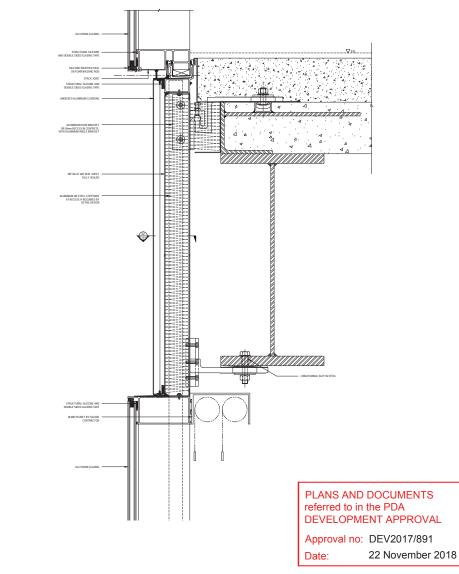


BASEMENT\_03\_

JUBILEE PLACE ARCHITECTURAL CHANGE APPLICATION REV C | 07.11.2018

**BREWERS STREET ELEVATION** 

٦ 癕 ALUMINUM HOCK BRACKET OR 50mm RECESS IN CONTRETE, WITH ALUMINUM ANGLE BRACKET ۲ METALLIC AIR SEAL SHEET FULLY SEALED BY OTHERS ANCIDIZED ALUMINUM SHADOW BOX BACKPAN OPEN SPANDREL TO BE COMFIRMED WITH JV3 MODEL



#### DETAIL A - TYPICAL FAÇADE STACK JOINT

#### DETAIL B - DETAIL THROUGH FAÇADE RECESSES

JUBILEE PLACE ARCHITECTURAL CHANGE APPLICATION REV C | 02.11.2018

Queensland

# FAÇADE + BENCHMARK IMAGES

THE GLAZING IS TO BE LOW IRON CLEAR SUBSTRATE, TRIPLE LOW-E COATING, VLT: 60%, EXTERNAL REFLECTIVITY: 15%, SHGC: 0.28) REVISED CURVED FORM TO SOFTEN THE PROPOSED TOWER; CREATE REFERENCE TO HERITAGE DETAIL BELOW. THIS IS TO PROVIDE A HIGH LEVEL OF TRANSPARENCY TO REVEAL THE 'CLOAKED' STRUCTURE



PROPOSED GLAZING FAÇADE BENCHMARK: 333 GEORGE STREET SYDNEY







STRUCTURE SEEN THROUGH FAÇADE



INSIDE TO OUT STRUCTURAL APPROACH



**CONSTRUCTION + FAÇADE INTERFACE** 

PROPOSED BENCHMARKS WITH STRUCTURE BEHIND TRANSPARENT GLASS

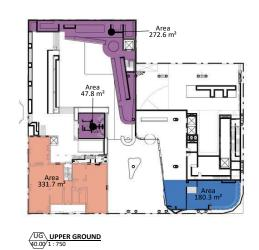
PLANS AND DOCUMENTS<br/>referred to in the PDA<br/>DEVELOPMENT APPROVALApproval no:DEV2017/891<br/>Date:22 November 2018

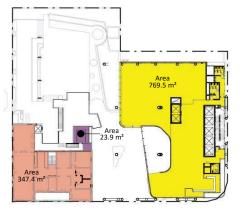
BlightRayner



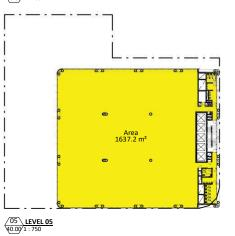
# **GROSS FLOOR AREA** UPPER GROUND TO LEVEL 10

PLANS AND DOCUMENTS referred to in the PDA DEVELOPMENT APPROVAL		
Approval no: DEV2017/891		Government
Date:	22 November 2018	

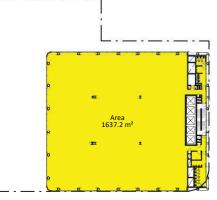




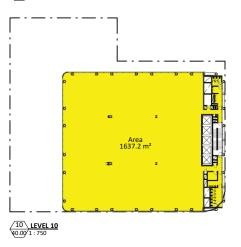




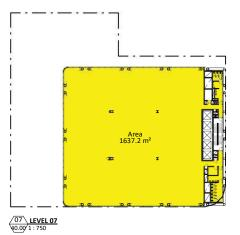


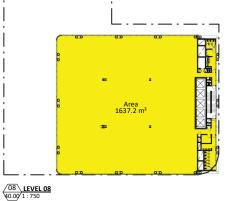






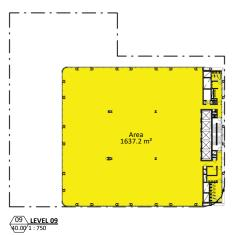
√<sup>03</sup> LEVEL 03 ¥0.00<sup>9</sup> 1:750





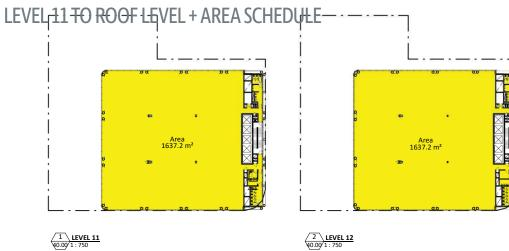
Area 1637.2 m<sup>2</sup>

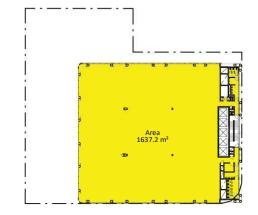
04 LEVEL 04 40.00 1 : 750



JUBILEE PLACE ARCHITECTURAL CHANGE APPLICATION REV C | 07.11.2018

# **GROSS FLOOR AREA**





3 LEVEL 13 40.00 1 : 750

 	 L

4 LEVEL 14 40.00 1 : 750



Area Schedule (DA GFA)		
Area	Level	

832.4 m²	UPPER GROUND
1140.9 m²	LEVEL 01
880.8 m²	LEVEL 02
764.6 m²	LEVEL 03
1637.2 m²	LEVEL 04
1637.2 m²	LEVEL 05
1637.2 m²	LEVEL 06
1637.2 m²	LEVEL 07
1637.2 m²	LEVEL 08
1637.2 m²	LEVEL 09
1637.2 m²	LEVEL 10
1637.2 m²	LEVEL 11
1637.2 m²	LEVEL 12
1637.2 m²	LEVEL 13
150.4 m²	LEVEL 14
20141.0 m²	

 $\oslash$ 

